

## CITY OF ATASCADERO CITY COUNCIL AGENDA

## **HYBRID MEETING INFORMATION:**

The City Council meeting <u>will be available via teleconference</u> for those who wish to participate remotely. The City Council meeting will also be held in the City Council Chambers and in-person attendance will be available at that location.

#### **HOW TO OBSERVE THE MEETING REMOTELY:**

To participate remotely, residents can livestream the meeting on Zoom, SLO-SPAN.org, on Spectrum cable Channel 20 in Atascadero, and listen live on KPRL Radio 1230AM and 99.3FM. The video recording of the meeting will repeat daily on Channel 20 at 1:00 am, 9:00 am, and 6:00 pm and will be available through the City's website and on the City's YouTube Channel. To participate remotely using the Zoom platform please visit:

https://us02web.zoom.us/webinar/register/WN\_ZwJ7a031S3KXauEym9ehaA

## **HOW TO SUBMIT PUBLIC COMMENT:**

Public comment may be provided in-person or remotely. Call **(669) 900-6833** (Meeting ID: 889 2347 9018) to listen and provide public comment via phone or via the **Zoom** platform using the link above.

Note that the Zoom participation option is provided to the public as a courtesy in order to facilitate participation. The City does not, however, guarantee that meeting participation will be available via Zoom. If Zoom participation is not enabled, or turned off, the meeting will continue with public attendance in-person only.

Written public comments are accepted at <a href="cityclerk@atascadero.org">cityclerk@atascadero.org</a>. Comments should identify the Agenda Item Number in the subject line of the email. Such comments will be forwarded to the City Council and made a part of the administrative record. To ensure distribution to the City Council before consideration of an item, please submit comments not later than 12:00 p.m. the day of the meeting. All correspondence will be distributed to the City Council, posted on the City's website, and be made part of the official public record of the meeting. Please note, comments will not be read into the record. Please be aware that communications sent to the City Council are public records and are subject to disclosure pursuant to the California Public Records Act and Brown Act unless exempt from disclosure under applicable law. Communications will not be edited for redactions and will be printed/posted as submitted.

## **AMERICAN DISABILITY ACT ACCOMMODATIONS:**

Any member of the public who needs accommodations should contact the City Clerk's Office at <a href="mailto:cityclerk@atascadero.org">cityclerk@atascadero.org</a> or by calling 805-470-3400 at least 48 hours prior to the meeting or time when services are needed. The City will use their best efforts to provide reasonable accommodations to afford as much accessibility as possible while also maintaining public safety in accordance with the City procedure for resolving reasonable accommodation requests.

## **DISCLOSURE OF CAMPAIGN CONTRIBUTIONS:**

Pursuant to Government Code § 84308, City Council Members are disqualified and not able to participate in any agenda item involving contracts (other than competitively bid, labor, or personal employment contracts), franchises, discretionary land use permits and other entitlements if the City Council Member received more than \$250 in campaign contributions from the applicant or contractor, an agent of the applicant or contractor, or any financially interested participant who actively supports or opposes the City's decision on the agenda item since January 1, 2023. Members of the City Council who have received, and applicants, contractors or their agents who have made, campaign contributions totaling more than \$250 to a City Council Member since January 1, 2023, are required to disclose that fact for the official record of the subject proceedings. Disclosures must include the amount of the campaign contribution and identify the recipient City Council Member and may be made either in writing to the City Clerk before the agenda item or by verbal disclosure during consideration.

City Council agendas and minutes may be viewed on the City's website:

www.atascadero.org/agendas

Copies of the staff reports or other documentation relating to each item of business referred to on the Agenda are on file in the office of the City Clerk and are available for public inspection on our website, <a href="https://www.atascadero.org">www.atascadero.org</a>. Contracts, Resolutions and Ordinances will be allocated a number once they are approved by the City Council. The Minutes of this meeting will reflect these numbers. All documents submitted by the public during Council meetings that are made a part of the record or referred to in their statement will be noted in the Minutes and available for review by contacting the City Clerk's office. All documents will be available for public inspection by appointment during City Hall business hours.



# CITY OF ATASCADERO CITY COUNCIL

## **AGENDA**

Tuesday, March 26, 2024

City Hall Council Chambers, Fourth Floor 6500 Palma Avenue, Atascadero, California

City Council Regular Session: 6:00 P.M.

REGULAR SESSION - CALL TO ORDER: 6:00 P.M.

PLEDGE OF ALLEGIANCE: Council Member Newsom

ROLL CALL: Mayor Moreno

Mayor Pro Tem Funk Council Member Bourbeau Council Member Dariz Council Member Newsom

APPROVAL OF AGENDA: Roll Call

Recommendation: Council:

- 1. Approve this agenda.
- 2. Waive the reading in full of all ordinances appearing on this agenda; titles of the ordinances will be read aloud by the City Clerk at the first reading, after the motion and before the City Council votes.
- A. CONSENT CALENDAR: (All items on the consent calendar are considered to be routine and non-controversial by City staff and will be approved by one motion if no member of the Council or public wishes to comment or ask questions. If comment or discussion is desired by anyone, the item will be removed from the Consent Calendar and will be considered in the listed sequence with an opportunity for any member of the public to address the Council concerning the item before action is taken.)
  - 1. City Council Draft Minutes March 12, 2024 Regular Meeting
    - Recommendation: Council approve the March 12, 2024, Draft City Council Regular Meeting Minutes. [City Clerk]
  - 2. February 2024 Accounts Payable and Payroll
    - Fiscal Impact: \$4,731,855.33
    - Recommendation: Council approve certified City accounts payable, payroll and payroll vendor checks for February 2024. [Administrative Services]

## 3. December 2023 Investment Report

- Fiscal Impact: None.
- Recommendation: Council receive and file the City Treasurer's report for quarter ending December 31, 2023. [City Treasurer]

## 4. Weed Abatement and Vegetation Management Services Contract Award

- Fiscal Impact: \$130,660 annually in budgeted funds.
- Recommendation: Council award a services contract agreement up to \$130,660 annually with Hansen Bros Custom Farming to provide weed abatement and vegetation management services for two years, with three optional annual extensions, for a total not to exceed of five years.
   [Fire & Emergency Services]

**UPDATES FROM THE CITY MANAGER:** (The City Manager will give an oral report on any current issues of concern to the City Council.)

**COMMUNITY FORUM:** (This portion of the meeting is reserved for persons wanting to address the Council on any matter not on this agenda and over which the Council has jurisdiction. Speakers are limited to three minutes. Please state your name for the record before making your presentation. Comments made during Community Forum will not be a subject of discussion. A maximum of 30 minutes will be allowed for Community Forum, unless changed by the Council. Comments will be allowed for the entire 30-minute period so if the final speaker has finished before the 30-minute period has ended and a member of the public wishes to make a comment after the Council has commenced another item, the member should alert the Clerk within the 30-minute period of their desire to make a comment and the Council will take up that comment upon completion of the item which was commenced. Any members of the public who have questions or need information may contact the City Clerk's Office, between the hours of 8:30 a.m. and 5:00 p.m. at (805) 470-3400, or cityclerk@atascadero.org.)

#### B. PUBLIC HEARINGS: None

#### C. MANAGEMENT REPORTS:

## 1. General Plan Update Project

- Fiscal Impact: None.
- Recommendation: Council and community receive an update on the General Plan Update project, provide direction to staff on key policy questions including the draft General Plan Map, and provide staff feedback on next steps. [Community Development]

## 2. General Plan & Housing Element Annual Progress Report 2023

- Fiscal Impact: None.
- Recommendation: Council review and accept the Annual General Plan and Housing Element Progress Reports for 2023. [Community Development]

## 3. Consideration of Sales Tax Measure

- Fiscal Impact: The total cost of placing the measure on the ballot and engage in an educational and outreach program is estimated to be approximately \$45,000 of budgeted General Funds.
- Recommendation: Council:
  - 1. Direct staff to prepare a Draft Resolution and Ordinance for City Council consideration at the June 11, 2024, meeting to place a ½-cent local sales tax override measure on the November 2024 ballot.

- 2. Provide staff direction on what should be included in the Draft Ordinance. [City Manager]
- **D. COUNCIL ANNOUNCEMENTS AND COMMITTEE REPORTS:** (On their own initiative, Council Members may make a brief announcement or a brief report on their own activities. The following represent standing committees. Informative status reports will be given, as felt necessary):

## Mayor Moreno

- 1. City Selection Committee
- 2. County Mayors Round Table
- 3. Regional Economic Action Coalition (REACH)
- 4. SLO Council of Governments (SLOCOG)
- 5. SLO Regional Transit Authority (RTA)

## Mayor Pro Tem Funk

- 1. Atascadero Basin Ground Water Sustainability Agency (GSA)
- 2. Design Review Committee
- 3. Homeless Services Oversight Council

## Council Member Bourbeau

- 1. City of Atascadero Finance Committee
- 2. City / Schools Committee
- 3. Integrated Waste Management Authority (IWMA)
- 4. SLO County Water Resources Advisory Committee (WRAC)

## Council Member Dariz

- 1. Air Pollution Control District
- 2. California Joint Powers Insurance Authority (CJPIA) Board
- 3. Community Action Partnership of San Luis Obispo (CAPSLO)
- 4. Design Review Committee
- 5. Visit SLO CAL Advisory Committee

## Council Member Newsom

- 1. City of Atascadero Finance Committee
- 2. City / Schools Committee
- 3. League of California Cities Council Liaison
- E. INDIVIDUAL DETERMINATION AND / OR ACTION: (Council Members may ask a question for clarification, make a referral to staff or take action to have staff place a matter of business on a future agenda. The Council may take action on items listed on the Agenda.)
  - 1. City Council
  - 2. City Clerk
  - 3. City Treasurer
  - 4. City Attorney
  - 5. City Manager

#### **ADJOURNMENT**

ITEM NUMBER: DATE: A-1 03/26/24



# CITY OF ATASCADERO CITY COUNCIL

## **DRAFT MINUTES**

Tuesday, March 12, 2024

City Hall Council Chambers, Fourth Floor 6500 Palma Avenue, Atascadero, California

City Council Regular Session: 6:00 P.M.

<u>Successor Agency to the Community</u> Redevelopment Agency of Atascadero: Immediately following conclusion of the City Council Regular Session

#### REGULAR SESSION — CALL TO ORDER: 6:00 P.M.

Mayor Pro Tem Funk called the meeting to order at 6:01 P.M. and Council Member Dariz led the Pledge of Allegiance.

## **ROLL CALL:**

Present: Council Members Bourbeau, Dariz, Newsom, and Mayor Pro Tem Funk

Absent: Mayor Moreno

Others Present: None

Staff Present: City Manager Jim Lewis, Administrative Services Director Jeri Rangel,

Community Development Director Phil Dunsmore, Fire Chief Casey Bryson, Police Chief Dan Suttles, City Attorney Dave Fleishman, Deputy City Manager/City Clerk Lara Christensen, and Deputy City Manager –

IT Luke Knight.

## **APPROVAL OF AGENDA:**

MOTION BY: Bourbeau SECOND BY: Dariz

1. Approve this agenda.

2. Waive the reading in full of all ordinances appearing on this agenda; titles of the ordinances will be read aloud by the City Clerk at the first reading, after the motion and before the City Council votes.

AYES (4): Bourbeau, Dariz, Newsom, and Funk

ABSENT (1): Moreno

Passed 4-0

ITEM NUMBER: A-1 DATE: 03/26/24

#### A. CONSENT CALENDAR:

## 1. City Council Draft Minutes - February 27, 2024 Regular Meeting

 Recommendation: Council approve the February 27, 2024, Draft City Council Regular Meeting Minutes. [City Clerk]

Item #A-2 was removed from the Consent Calendar by Geoff Auslen for separate discussion and vote.

MOTION BY: Bourbeau SECOND BY: Newsom

## 1. Approve Consent Calendar Item #A-1.

AYES (4): Bourbeau, Dariz, Newsom, and Funk

ABSENT (1): Moreno

## Passed 4-0

# 2. <u>Second Reading of Text Amendments to Title 3: Finance and Title 9: Planning & Zoning</u>

Fiscal Impact: None.

Recommendation: Council adopt, on second reading, by title only, Draft Ordinance entitled: "An Ordinance of the City Council of the City of Atascadero, California, Amending Various Chapters and Sections Within Title 3: Finance and Title 9: Planning & Zoning, of the Atascadero Municipal Code for General Plan and Processing Consistency and to Provide Clarity Related to Development Standards and Land Use Definitions."
[Community Development]

Mayor Pro Tem Funk opened the Public Comment period.

#### **PUBLIC COMMENT:**

The following persons spoke on this item: Geoff Auslen.

Mayor Pro Tem Funk closed the Public Comment period.

MOTION BY: Bourbeau SECOND BY: Dariz

## 1. Approve Consent Calendar Item #A-2 (#A-2: Ordinance No. 670).

AYES (4): Bourbeau, Dariz, Newsom, and Funk

ABSENT (1): Moreno

#### Passed 4-0

#### **UPDATES FROM THE CITY MANAGER:**

City Manager Lewis gave an update on projects and events within the City.

#### **COMMUNITY FORUM:**

The following persons spoke by telephone or through the webinar: Wendy Lewis and Geoff Auslen.

## B. PUBLIC HEARINGS: None.

ITEM NUMBER: A-1 DATE: 03/26/24

#### C. MANAGEMENT REPORTS:

# 1. <u>The Taxpayer Protection and Government Accountability Act Initiative No.</u> 21-0042A1

- <u>Fiscal Impact</u>: No current fiscal impact; if approved, the Taxpayer Protection and Government Accountability Act will take billions of dollars away from local government services statewide.
- Recommendation: Council adopt Draft Resolution opposing Initiative No. 21-0042A1, the Taxpayer Protection and Government Accountability Act. [City Manager]

City Manager Lewis and CalCities Channel Counties Division Regional Public Affairs Manager Dave Mullinax gave the report and answered questions from the Council.

## Mayor Pro Tem Funk opened the Public Comment period.

#### **PUBLIC COMMENT:**

The following persons spoke on this item: Geoff Auslen and Gary Kirkland.

## Mayor Pro Tem Funk closed the Public Comment period.

MOTION BY: Newsom SECOND BY: Dariz

# 1. Adopt Draft Resolution opposing Initiative No. 21-0042A1, the Taxpayer Protection and Government Accountability Act (Resolution No. 2024-004)

AYES (4): Bourbeau, Dariz, Newsom, and Funk

ABSENT (1): Moreno

## Passed 4-0

Mayor Pro Tem Funk recessed the Meeting at 7:31 P.M.
Mayor Pro Tem Funk reconvened the Meeting with all present at 7:37 P.M.

#### D. COUNCIL ANNOUNCEMENTS AND COMMITTEE REPORTS:

The following Council Members gave brief update reports on their committees since their last Council meeting:

#### Mayor Pro Tem Funk

- 1. Atascadero Basin Ground Water Sustainability Agency (GSA)
- 2. Design Review Committee
- 3. Homeless Services Oversight Council

Mayor Pro Tem Funk also mentioned that she will attend the monthly Mayors Roundtable meeting on behalf of Mayor Moreno.

## Council Member Bourbeau

3. Integrated Waste Management Authority (IWMA)

## E. INDIVIDUAL DETERMINATION AND / OR ACTION: None.

ITEM NUMBER: A-1 DATE: 03/26/24

	_	_					
		$\overline{}$					NIT
_					NIN	/	
	_	$\mathbf{L}_{\mathbf{L}}$	•	UR		/I L	

Mayor Pro Tem Funk adjourned the meeting at 7:39 P.M.

**MINUTES PREPARED BY:** 

\_\_\_\_\_

Lara K. Christensen City Clerk

APPROVED:



## Atascadero City Council

## Staff Report - Administrative Services Department

## February 2024 Accounts Payable and Payroll

## RECOMMENDATION:

Council approve certified City accounts payable, payroll and payroll vendor checks for February 2024.

## DISCUSSION:

Attached for City Council review and approval are the following:

<u>Payroll</u>			
Dated	2/1/24	Checks # 35975-35985	\$ 13,078.19
		Direct Deposits	359,273.50
Dated	2/15/24	Checks # 35986-35995	6,672.28
		Direct Deposits	385,401.09
Dated	2/29/24	Checks # 35996-36003	7,441.10
		Direct Deposits	397,873.11
Account	s Payable		
Dated 2/	1/24-2/29/24	Checks # 177068 - 177361	
		& EFTs 5037-5067	 3,562,116.06
		TOTAL AMOUNT	\$ 4,731,855.33

## FISCAL IMPACT:

Total expenditures for all funds is

\$ 4,731,855.33

## **CERTIFICATION:**

The undersigned certifies that the attached demands have been released for payment and that funds are available for these demands.

Jeri Range

Director of Administrative Services

## ATTACHMENT:

February 2024 Eden Warrant Register in the amount of

\$ 3,562,116.06

<u>Disbursement Listing</u>

For the Month of January 2024

ITEM NUMBER: DATE: ATTACHMENT:

Check <u>Number</u>	Check Date	Vendor	Description	Amount
5037	02/01/2024	ANTHEM BLUE CROSS HSA	Payroll Vendor Payment	12,566.67
5038	02/01/2024	STATE DISBURSEMENT UNIT	Payroll Vendor Payment	283.84
177068	02/01/2024	ATASCADERO MID MGRS ORG UNION	Payroll Vendor Payment	40.00
177069	02/01/2024	ATASCADERO POLICE OFFICERS	Payroll Vendor Payment	2,456.25
177070	02/01/2024	ATASCADERO PROF. FIREFIGHTERS	Payroll Vendor Payment	1,151.80
177071	02/01/2024	EMPOWER ANNUITY INS CO	Payroll Vendor Payment	7,859.80
177072	02/01/2024	IAFF MERP	Payroll Vendor Payment	1,900.00
177073	02/01/2024	MISSIONSQUARE	Payroll Vendor Payment	9,960.95
177074	02/01/2024	MISSIONSQUARE RETIREMENT	Accounts Payable Check	125.00
177075	02/01/2024	NATIONWIDE RETIREMENT SOLUTION	Payroll Vendor Payment	706.41
5039	02/02/2024	CALIF PUBLIC EMPLOYEES RETIREMENT SYSTEM	Payroll Vendor Payment	23,608.77
5040	02/02/2024	CALIF PUBLIC EMPLOYEES RETIREMENT SYSTEM	Payroll Vendor Payment	35,159.42
5041	02/02/2024	CALIF PUBLIC EMPLOYEES RETIREMENT SYSTEM	Payroll Vendor Payment	2,756.82
5042	02/02/2024	CALIF PUBLIC EMPLOYEES RETIREMENT SYSTEM	Payroll Vendor Payment	2,843.90
5043	02/02/2024	CALIF PUBLIC EMPLOYEES RETIREMENT SYSTEM	Payroll Vendor Payment	8,528.31
5044	02/02/2024	CALIF PUBLIC EMPLOYEES RETIREMENT SYSTEM	Payroll Vendor Payment	11,191.76
5045	02/02/2024	CALIF PUBLIC EMPLOYEES RETIREMENT SYSTEM	Payroll Vendor Payment	16,868.73
5046	02/02/2024	CALIF PUBLIC EMPLOYEES RETIREMENT SYSTEM	Payroll Vendor Payment	24,921.18
177076	02/02/2024	WEX BANK - BUSINESS UNIVERSAL	Accounts Payable Check	12,213.94
177077	02/02/2024	WEX BANK - WEX FLEET UNIVERSAL	Accounts Payable Check	9,002.69
5047	02/05/2024	SEIU LOCAL 620	Payroll Vendor Payment	902.04
177078	02/05/2024	ANTHEM BLUE CROSS HEALTH	Payroll Vendor Payment	229,227.99
5048	02/06/2024	RABOBANK, N.A.	Payroll Vendor Payment	60,670.12
5049	02/06/2024	EMPLOYMENT DEV DEPARTMENT	Payroll Vendor Payment	18,114.77
5050	02/06/2024	EMPLOYMENT DEV. DEPARTMENT	Payroll Vendor Payment	3,193.05
177079	02/09/2024	2 MEXICANS, LLC	Accounts Payable Check	1,178.50
177080	02/09/2024	A & T ARBORISTS & VEGETATION	Accounts Payable Check	13,150.00
177081	02/09/2024	ACCURATE MAILING SERVICE	Accounts Payable Check	282.24
177082	02/09/2024	AGP VIDEO, INC.	Accounts Payable Check	2,350.00
177083	02/09/2024	AKA ENGINEERING COMPANY	Accounts Payable Check	1,636.38
177084	02/09/2024	ALL SIGNS AND GRAPHICS, INC.	Accounts Payable Check	190.31
177085	02/09/2024	ALLTECH SERVICES, INC.	Accounts Payable Check	21,018.78
177086	02/09/2024	ALTHOUSE & MEADE, INC.	Accounts Payable Check	850.00
177087	02/09/2024	AMERICAN WEST TIRE & AUTO INC	Accounts Payable Check	20.00
177088	02/09/2024	ANTECH DIAGNOSTICS	Accounts Payable Check	146.23
177089	02/09/2024	AT&T	Accounts Payable Check	805.11
177090	02/09/2024	AT&T	Accounts Payable Check	3,623.04
177091	02/09/2024	AT&T	Accounts Payable Check	762.34
177092	02/09/2024	AT&T	Accounts Payable Check	400.00
177093	02/09/2024	ATASCADERO HAY & FEED	Accounts Payable Check	2,337.34

Disbursement Listing

For the Month of January 2024

ITEM NUMBER: DATE: ATTACHMENT:

Check Number	Check Date	Vendor	Description	Amount
177094	02/09/2024	ATKINSON CONCRETE CONSTRUCTION	Accounts Payable Check	11,314.59
177095	02/09/2024	TERRIE BANISH	Accounts Payable Check	464.00
177096	02/09/2024	BASSETT'S CRICKET RANCH,INC.	Accounts Payable Check	634.00
177097	02/09/2024	BERRY MAN, INC.	Accounts Payable Check	964.65
177098	02/09/2024	TOM BIRKENFELD	Accounts Payable Check	240.00
177099	02/09/2024	CASSANDRA BLANGSTED	Accounts Payable Check	22.00
177100	02/09/2024	COOPER BONECK	Accounts Payable Check	240.00
177101	02/09/2024	BRANCH SMITH PROPERTIES	Accounts Payable Check	386.00
177102	02/09/2024	BRENDLER JANITORIAL SERVICE	Accounts Payable Check	970.00
177103	02/09/2024	BREZDEN PEST CONTROL, INC.	Accounts Payable Check	70.00
177104	02/09/2024	SHEA T. BUCKLEY	Accounts Payable Check	68.00
177105	02/09/2024	BUREAU VERITAS NORTH AMERICA	Accounts Payable Check	930.00
177106	02/09/2024	AIDEN J. CAPOZZOLI	Accounts Payable Check	198.00
177107	02/09/2024	MARK R. CAPOZZOLI	Accounts Payable Check	54.00
177108	02/09/2024	CASEY PRINTING, INC.	Accounts Payable Check	2,279.32
177109	02/09/2024	MORGAN R. CATHEY	Accounts Payable Check	34.00
177110	02/09/2024	CDCE, INC.	Accounts Payable Check	8,916.93
177111	02/09/2024	CHARTER COMMUNICATIONS	Accounts Payable Check	6,094.27
177112	02/09/2024	AUDREY S. COHEN	Accounts Payable Check	108.00
177113	02/09/2024	CRYSTAL SPRINGS WATER	Accounts Payable Check	20.00
177114	02/09/2024	CULLIGAN SANTA MARIA	Accounts Payable Check	503.78
177115	02/09/2024	SHARON J. DAVIS	Accounts Payable Check	409.50
177116	02/09/2024	NICHOLAS DEBAR	Accounts Payable Check	300.00
177117	02/09/2024	JOE DEBRUIN, PH.D.	Accounts Payable Check	360.00
177118	02/09/2024	JUAN MIGUEL DELOS TRINO	Accounts Payable Check	68.00
177119	02/09/2024	JULIANNE E. DELOS TRINO	Accounts Payable Check	102.00
177120	02/09/2024	DELTA LIQUID ENERGY	Accounts Payable Check	800.69
177121	02/09/2024	DFM ASSOCIATES	Accounts Payable Check	76.12
177122	02/09/2024	PHILIP DUNSMORE	Accounts Payable Check	300.00
177123	02/09/2024	EL CAMINO HOMELESS ORG.	Accounts Payable Check	15,000.00
177124	02/09/2024	EL CAMINO VETERINARY HOSP	Accounts Payable Check	972.41
177125	02/09/2024	STEVEN J. ERNST	Accounts Payable Check	114.00
177126	02/09/2024	FENCE FACTORY ATASCADERO	Accounts Payable Check	268.79
177127	02/09/2024	CODY FERRIS	Accounts Payable Check	240.00
177128	02/09/2024	FGL ENVIRONMENTAL	Accounts Payable Check	105.00
177129	02/09/2024	FIESTA MAHAR MANUFACTURNG CORP	Accounts Payable Check	443.45
177130	02/09/2024	FIGUEROA'S TIRES	Accounts Payable Check	239.25
177131	02/09/2024	FORNIDA LLC	Accounts Payable Check	6,014.13
177132	02/09/2024	TIMOTHY K. FOSTER	Accounts Payable Check	252.00
177133	02/09/2024	MCKENNA M. FREITAS	Accounts Payable Check	102.00

Disbursement Listing

For the Month of January 2024

ITEM NUMBER: DATE: ATTACHMENT:

Check Number	Check Date	Vendor	Description	Amount
177134	02/09/2024	ANTHONY C. GARCIA	Accounts Payable Check	85.00
177135	02/09/2024	GAS COMPANY	Accounts Payable Check	1,414.29
177136	02/09/2024	ALEX GENTILLY	Accounts Payable Check	240.00
177137	02/09/2024	GHS PARTS, INC.	Accounts Payable Check	23.45
177138	02/09/2024	STEVEN S. GREY, JR.	Accounts Payable Check	102.00
177139	02/09/2024	SCOTT GROOMER	Accounts Payable Check	240.00
177140	02/09/2024	KADEN GROSECLOSE	Accounts Payable Check	80.00
177141	02/09/2024	HANSEN BRO'S CUSTOM FARMING	Accounts Payable Check	6,104.41
177142	02/09/2024	KELLIE K. HART	Accounts Payable Check	54.60
177143	02/09/2024	ANDREW HAWKINS	Accounts Payable Check	240.00
177144	02/09/2024	DAVID J. HAZELWOOD	Accounts Payable Check	85.00
177145	02/09/2024	BRETT HILDEBRAND	Accounts Payable Check	240.00
177148	02/09/2024	HOME DEPOT CREDIT SERVICES	Accounts Payable Check	6,637.79
177149	02/09/2024	INFORMATION TECHNOLOGY	Accounts Payable Check	1,212.03
177150	02/09/2024	INTERWEST CONSULTING GROUP INC	Accounts Payable Check	2,210.00
177151	02/09/2024	IRON MOUNTAIN RECORDS MGMNT	Accounts Payable Check	285.54
177152	02/09/2024	ZACHARIAH JACKSON	Accounts Payable Check	240.00
177153	02/09/2024	JEFF & TONY'S DSD, LLC	Accounts Payable Check	523.05
177154	02/09/2024	JK'S UNLIMITED, INC.	Accounts Payable Check	3,095.25
177155	02/09/2024	JOANN HEAD LAND SURVEYING	Accounts Payable Check	1,717.00
177156	02/09/2024	JOE A. GONSALVES & SON	Accounts Payable Check	3,000.00
177157	02/09/2024	HANNA LANDIS	Accounts Payable Check	15.72
177158	02/09/2024	COLETTE LAYTON	Accounts Payable Check	240.00
177159	02/09/2024	LEAGUE OF CALIFORNIA CITIES	Accounts Payable Check	300.00
177160	02/09/2024	LEE WILSON ELECTRIC CO. INC	Accounts Payable Check	1,428.00
177161	02/09/2024	JAMES R. LEWIS	Accounts Payable Check	300.00
177162	02/09/2024	LIN LI	Accounts Payable Check	288.00
177163	02/09/2024	LIFE ASSIST, INC.	Accounts Payable Check	1,203.57
177164	02/09/2024	JACKSON LIGHT	Accounts Payable Check	240.00
177165	02/09/2024	THOMAS LITTLE	Accounts Payable Check	240.00
177166	02/09/2024	LONELY OAK ARTS	Accounts Payable Check	200.00
177167	02/09/2024	LARISSE LOPEZ	Accounts Payable Check	164.00
177168	02/09/2024	ANDREW LUERA	Accounts Payable Check	240.00
177169	02/09/2024	MATTHEW MADRIGAL	Accounts Payable Check	240.00
177170	02/09/2024	MARBORG INDUSTRIES	Accounts Payable Check	73.05
177171	02/09/2024	MBS LAND SURVEYS	Accounts Payable Check	5,600.00
177172	02/09/2024	MEDSTOP URGENT CARE CENTER	Accounts Payable Check	450.00
177173	02/09/2024	MID-COAST MOWER & SAW, INC.	Accounts Payable Check	54.26
177174	02/09/2024	MIG	Accounts Payable Check	15,725.44
177175	02/09/2024	MINER'S ACE HARDWARE	Accounts Payable Check	391.81

Disbursement Listing

For the Month of January 2024

ITEM NUMBER: DATE: ATTACHMENT:

Check Number	Check Date	Vendor	Description	Amount
177176	02/09/2024	TROY J. MITCHELL, SR.	Accounts Payable Check	1,192.50
177177	02/09/2024	MIWALL CORPORATION	Accounts Payable Check	2,365.50
177178	02/09/2024	MV TRANSPORTATION, INC.	Accounts Payable Check	11,724.58
177179	02/09/2024	KYLE NAKAZAWA	Accounts Payable Check	240.00
177180	02/09/2024	NCI AFFILIATES, INC	Accounts Payable Check	50.00
177181	02/09/2024	KELLYE R. NETZ	Accounts Payable Check	190.00
177182	02/09/2024	PAUL NETZ	Accounts Payable Check	240.00
177183	02/09/2024	NEW TIMES	Accounts Payable Check	593.50
177184	02/09/2024	NUTRIEN AG SOLUTIONS, INC.	Accounts Payable Check	1,517.66
177185	02/09/2024	OCCUPATIONAL HEALTH CTRS OF CA	Accounts Payable Check	929.00
177186	02/09/2024	RON OVERACKER	Accounts Payable Check	294.00
177189	02/09/2024	PACIFIC GAS AND ELECTRIC	Accounts Payable Check	84,024.03
177190	02/09/2024	DEAN PERICIC	Accounts Payable Check	240.00
177191	02/09/2024	GRAYSON J. POWER	Accounts Payable Check	85.00
177192	02/09/2024	PROCARE JANITORIAL SUPPLY,INC.	Accounts Payable Check	748.06
177193	02/09/2024	MCKENZIE R. PULLEN	Accounts Payable Check	108.00
177194	02/09/2024	RAINSCAPE, A LANDSCAPE SVC CO.	Accounts Payable Check	7,902.00
177195	02/09/2024	JERI RANGEL	Accounts Payable Check	387.00
177196	02/09/2024	RECOGNITION WORKS	Accounts Payable Check	12.07
177197	02/09/2024	MIGUEL REED	Accounts Payable Check	68.00
177198	02/09/2024	BRIAN S. RICKS	Accounts Payable Check	160.00
177199	02/09/2024	BRANDON ROBERTS	Accounts Payable Check	240.00
177200	02/09/2024	CHRISTOPHER R. ROBINSON	Accounts Payable Check	240.00
177201	02/09/2024	CORBIN J. ROSSI	Accounts Payable Check	152.00
177202	02/09/2024	SCHAAF & WHEELER	Accounts Payable Check	5,110.00
177203	02/09/2024	SECURITAS TECHNOLOGY CORPORATN	Accounts Payable Check	348.18
177204	02/09/2024	SERVICE SYSTEMS ASSC, INC.	Accounts Payable Check	2,500.00
177205	02/09/2024	JAREN SILVA	Accounts Payable Check	164.00
177206	02/09/2024	OWEN T. SMITH	Accounts Payable Check	108.00
177207	02/09/2024	SOFTWAREONE, INC.	Accounts Payable Check	88,715.47
177208	02/09/2024	SOUTH COAST EMERGENCY VEH SVC	Accounts Payable Check	2,138.86
177209	02/09/2024	SOUZA CONSTRUCTION, INC.	Accounts Payable Check	304,386.67
177210	02/09/2024	DANE J. STOVER	Accounts Payable Check	36.00
177211	02/09/2024	SUN BADGE COMPANY	Accounts Payable Check	159.72
177212	02/09/2024	SUNLIGHT JANITORIAL, INC.	Accounts Payable Check	1,650.00
177213	02/09/2024	TEMPLETON UNIFORMS, LLC	Accounts Payable Check	254.17
177214	02/09/2024	T-MOBILE USA, INC.	Accounts Payable Check	25.00
177215	02/09/2024	KARL O. TOERGE	Accounts Payable Check	144.00
177216	02/09/2024	TOWNSEND PUBLIC AFFAIRS, INC.	Accounts Payable Check	4,000.00
177217	02/09/2024	SKYLER E. TUCKER	Accounts Payable Check	144.00

Disbursement Listing

For the Month of January 2024

ITEM NUMBER: DATE: ATTACHMENT:

Check Number	Check Date	Vendor	Description	Amount
177218	02/09/2024	U.S. POSTAL SERVICE	Accounts Payable Check	3,000.00
177219	02/09/2024	UNITED RENTALS (NORTH AM), INC	Accounts Payable Check	1,410.49
177220	02/09/2024	UNITED STAFFING ASSC., INC.	Accounts Payable Check	116.77
177221	02/09/2024	USA BLUE BOOK	Accounts Payable Check	791.81
177222	02/09/2024	VERIZON WIRELESS	Accounts Payable Check	2,744.49
177223	02/09/2024	VINO VICE, INC.	Accounts Payable Check	376.00
177224	02/09/2024	VISIT SLO CAL	Accounts Payable Check	1,600.00
177225	02/09/2024	EVAN F. WANNER-BROWN	Accounts Payable Check	68.00
177226	02/09/2024	KAREN B. WYKE	Accounts Payable Check	1,059.30
177227	02/09/2024	YEH AND ASSOCIATES, INC.	Accounts Payable Check	640.15
177228	02/09/2024	YOUTH EVOLUTION SOCCER	Accounts Payable Check	600.00
177229	02/09/2024	ASHLEY ZAMORA	Accounts Payable Check	164.00
5051	02/14/2024	MCGRIFF INSURANCE SERVICE TRUIST INSURANCE H	Payroll Vendor Payment	1,422.94
5052	02/15/2024	ANTHEM BLUE CROSS HSA	Payroll Vendor Payment	13,466.67
177230	02/15/2024	ATASCADERO MID MGRS ORG UNION	Payroll Vendor Payment	40.00
177231	02/15/2024	ATASCADERO POLICE OFFICERS	Payroll Vendor Payment	2,456.25
177232	02/15/2024	ATASCADERO PROF. FIREFIGHTERS	Payroll Vendor Payment	1,151.80
177233	02/15/2024	EMPLOYMENT DEV. DEPARTMENT	Payroll Vendor Payment	8,861.00
177234	02/15/2024	EMPOWER ANNUITY INS CO	Payroll Vendor Payment	8,043.06
177235	02/15/2024	IAFF MERP	Payroll Vendor Payment	1,900.00
177236	02/15/2024	MISSIONSQUARE	Payroll Vendor Payment	9,550.15
177237	02/15/2024	NATIONWIDE RETIREMENT SOLUTION	Payroll Vendor Payment	661.04
5053	02/16/2024	STATE DISBURSEMENT UNIT	Payroll Vendor Payment	283.84
5054	02/16/2024	CALIF PUBLIC EMPLOYEES RETIREMENT SYSTEM	Payroll Vendor Payment	23,565.14
5055	02/16/2024	CALIF PUBLIC EMPLOYEES RETIREMENT SYSTEM	Payroll Vendor Payment	35,876.78
5056	02/16/2024	CALIF PUBLIC EMPLOYEES RETIREMENT SYSTEM	Payroll Vendor Payment	2,805.62
5057	02/16/2024	CALIF PUBLIC EMPLOYEES RETIREMENT SYSTEM	Payroll Vendor Payment	2,837.45
5058	02/16/2024	CALIF PUBLIC EMPLOYEES RETIREMENT SYSTEM	Payroll Vendor Payment	8,358.34
5059	02/16/2024	CALIF PUBLIC EMPLOYEES RETIREMENT SYSTEM	Payroll Vendor Payment	11,529.97
5060	02/16/2024	CALIF PUBLIC EMPLOYEES RETIREMENT SYSTEM	Payroll Vendor Payment	16,224.01
5061	02/16/2024	CALIF PUBLIC EMPLOYEES RETIREMENT SYSTEM	Payroll Vendor Payment	25,080.59
5062	02/20/2024	SEIU LOCAL 620	Payroll Vendor Payment	902.04
5063	02/20/2024	RABOBANK, N.A.	Payroll Vendor Payment	67,243.79
5064	02/20/2024	EMPLOYMENT DEV DEPARTMENT	Payroll Vendor Payment	20,799.28
5065	02/20/2024	EMPLOYMENT DEV. DEPARTMENT	Payroll Vendor Payment	3,280.68
5066	02/21/2024	BANK OF NEW YORK MELLON	Accounts Payable Check	109,377.18
177238	02/22/2024	VISIT SLO CAL	Accounts Payable Check	17,000.00
177239	02/23/2024	2 MEXICANS, LLC	Accounts Payable Check	529.50
177240	02/23/2024	ACCESS PUBLISHING	Accounts Payable Check	889.00
177241	02/23/2024	AIRGAS USA, LLC	Accounts Payable Check	575.57

**Disbursement Listing** 

For the Month of January 2024

ITEM NUMBER: DATE: ATTACHMENT:

Check Number	Check Date	Vendor	Description	Amount
177242	02/23/2024	ALLIANT INSURANCE SERVICES INC	Accounts Payable Check	150.00
177243	02/23/2024	ALPHA ELECTRIC SERVICE	Accounts Payable Check	614.60
177244	02/23/2024	AMERICAN WEST TIRE & AUTO INC	Accounts Payable Check	1,158.92
177246	02/23/2024	AT&T	Accounts Payable Check	1,264.66
177247	02/23/2024	AT&T	Accounts Payable Check	127.87
177249	02/23/2024	ATASCADERO MUTUAL WATER CO.	Accounts Payable Check	5,095.70
177250	02/23/2024	AVILA TRAFFIC SAFETY	Accounts Payable Check	391.50
177251	02/23/2024	ALISHA BANE	Accounts Payable Check	96.00
177252	02/23/2024	BELLA VISTA INVESTIGATIVE SERV	Accounts Payable Check	2,450.00
177253	02/23/2024	BELL'S PLUMBING REPAIR, INC.	Accounts Payable Check	544.00
177254	02/23/2024	BREZDEN PEST CONTROL, INC.	Accounts Payable Check	103.00
177255	02/23/2024	SHEA T. BUCKLEY	Accounts Payable Check	68.00
177256	02/23/2024	BURKE, WILLIAMS, & SORENSON LLP	Accounts Payable Check	9,786.25
177257	02/23/2024	BURT INDUSTRIAL SUPPLY	Accounts Payable Check	49.36
177258	02/23/2024	CANNON	Accounts Payable Check	82,410.00
177259	02/23/2024	AIDEN J. CAPOZZOLI	Accounts Payable Check	36.00
177260	02/23/2024	MARK R. CAPOZZOLI	Accounts Payable Check	36.00
177261	02/23/2024	CAROLLO ENGINEERS, INC.	Accounts Payable Check	22,863.50
177262	02/23/2024	MORGAN R. CATHEY	Accounts Payable Check	34.00
177263	02/23/2024	CHARTER COMMUNICATIONS	Accounts Payable Check	4,341.49
177264	02/23/2024	LARA CHRISTENSEN	Accounts Payable Check	403.74
177270	02/23/2024	CINTAS	Accounts Payable Check	5,648.83
177271	02/23/2024	KRISTINE CLARK	Accounts Payable Check	281.90
177272	02/23/2024	CLEATH-HARRIS GEOLOGISTS, INC.	Accounts Payable Check	7,206.10
177273	02/23/2024	AUDREY S. COHEN	Accounts Payable Check	54.00
177274	02/23/2024	HOLLY R. COLLINS	Accounts Payable Check	75.00
177275	02/23/2024	COLOR CRAFT PRINTING	Accounts Payable Check	156.60
177276	02/23/2024	CONSOR NORTH AMERICA, INC.	Accounts Payable Check	3,473.84
177277	02/23/2024	CSG CONSULTANTS, INC.	Accounts Payable Check	674.27
177278	02/23/2024	CUESTA POLYGRAPH & INVEST. LLC	Accounts Payable Check	1,100.00
177279	02/23/2024	CULLIGAN SANTA MARIA	Accounts Payable Check	156.86
177280	02/23/2024	CULLIGAN/CENTRAL COAST WTR TRT	Accounts Payable Check	70.00
177281	02/23/2024	JOE DEBRUIN, PH.D.	Accounts Payable Check	180.00
177282	02/23/2024	DEPARTMENT OF JUSTICE	Accounts Payable Check	655.00
177283	02/23/2024	DEPARTMENT OF TRANSPORTATION	Accounts Payable Check	10,392.64
177284	02/23/2024	EPIC IT SUPPORT	Accounts Payable Check	950.00
177285	02/23/2024	EXECUTIVE JANITORIAL	Accounts Payable Check	750.00
177286	02/23/2024	FAMCON PIPE AND SUPPLY, INC.	Accounts Payable Check	295.50
177287	02/23/2024	FENCE FACTORY ATASCADERO	Accounts Payable Check	722.27
177288	02/23/2024	FGL ENVIRONMENTAL	Accounts Payable Check	3,842.00

**Disbursement Listing** 

For the Month of January 2024

ITEM NUMBER: DATE: ATTACHMENT:

Check <u>Number</u>	Check Date	Vendor	Description	Amount
177289	02/23/2024	FILIPPIN ENGINEERING, INC.	Accounts Payable Check	51,806.05
177290	02/23/2024	FILIPPONI & THOMPSON DRILLING	Accounts Payable Check	200.00
177291	02/23/2024	FIRE CHIEFS ASSC OF SLO CO	Accounts Payable Check	75.00
177292	02/23/2024	TIMOTHY K. FOSTER	Accounts Payable Check	72.00
177293	02/23/2024	G. SOSA CONSTRUCTION, INC.	Accounts Payable Check	27,310.16
177294	02/23/2024	ANNE E. GALLAGHER	Accounts Payable Check	135.00
177295	02/23/2024	GAS COMPANY	Accounts Payable Check	3,182.12
177296	02/23/2024	GIERLICH-MITCHELL, INC.	Accounts Payable Check	26,039.64
177297	02/23/2024	STEVEN STEEL GREY, JR.	Accounts Payable Check	51.00
177298	02/23/2024	CHRISTOPHER HESTER	Accounts Payable Check	138.00
177299	02/23/2024	RACHEL HUNTER	Accounts Payable Check	444.18
177300	02/23/2024	INTERNATIONAL SECURITY PRODUCT	Accounts Payable Check	2,889.73
177301	02/23/2024	IRON MOUNTAIN RECORDS MGMNT	Accounts Payable Check	37.76
177302	02/23/2024	J. CARROLL CORPORATION	Accounts Payable Check	1,818.20
177303	02/23/2024	JOEBELLA COFFEE ROASTERS	Accounts Payable Check	87.50
177304	02/23/2024	KNECHT'S PLUMBING & HEATING	Accounts Payable Check	14,135.44
177305	02/23/2024	KPRL 1230 AM	Accounts Payable Check	320.00
177306	02/23/2024	JAMES R. LEWIS	Accounts Payable Check	403.74
177307	02/23/2024	LEXIPOL, LLC	Accounts Payable Check	937.40
177308	02/23/2024	LIFE ASSIST, INC.	Accounts Payable Check	606.72
177309	02/23/2024	EBONY LUCIEN	Accounts Payable Check	250.00
177310	02/23/2024	MADRONE LANDSCAPES, INC.	Accounts Payable Check	435.00
177311	02/23/2024	MARBORG INDUSTRIES	Accounts Payable Check	73.05
177312	02/23/2024	MICHAEL K. NUNLEY & ASSC, INC.	Accounts Payable Check	4,138.31
177313	02/23/2024	MINER'S ACE HARDWARE	Accounts Payable Check	82.57
177314	02/23/2024	MOSS, LEVY, & HARTZHEIM LLP	Accounts Payable Check	7,785.00
177315	02/23/2024	MOTOROLA SOLUTIONS, INC.	Accounts Payable Check	524.12
177316	02/23/2024	NEW TIMES	Accounts Payable Check	1,285.00
177317	02/23/2024	ODP BUSINESS SOLUTIONS, LLC	Accounts Payable Check	600.73
177318	02/23/2024	PACIFIC CNTRL COAST HLTH CTRS	Accounts Payable Check	940.00
177319	02/23/2024	PACIFIC GAS AND ELECTRIC	Accounts Payable Check	1,514.47
177320	02/23/2024	PADRE ASSOCIATES, INC.	Accounts Payable Check	5,228.14
177321	02/23/2024	PETERSON U-CART	Accounts Payable Check	271.88
177322	02/23/2024	GRAYSON J. POWER	Accounts Payable Check	51.00
177323	02/23/2024	PROFORCE LAW ENFORCEMENT	Accounts Payable Check	2,035.71
177324	02/23/2024	QUINCON, INC.	Accounts Payable Check	65,769.45
177325	02/23/2024	RAINSCAPE, A LANDSCAPE SVC CO.	Accounts Payable Check	1,810.00
177326	02/23/2024	DIEGO K. REED	Accounts Payable Check	119.00
177327	02/23/2024	RICHARD COWELL TACTICAL, LLC	Accounts Payable Check	651.50
177328	02/23/2024	RICK ENGINEERING COMPANY	Accounts Payable Check	66,375.07

**Disbursement Listing** 

For the Month of January 2024

ITEM NUMBER: DATE: ATTACHMENT: A-2 03/26/24 1

\$

3,562,116.06

Check <u>Number</u>	Check Date	Vendor	Description	Amount
177329	02/23/2024	BRIAN S. RICKS	Accounts Payable Check	120.00
177330	02/23/2024	SCHINDLER ELEVATOR CORP	Accounts Payable Check	490.11
177331	02/23/2024	SLO COUNTY SHERIFF'S OFFICE	Accounts Payable Check	54.00
177332	02/23/2024	OWEN T. SMITH	Accounts Payable Check	54.00
177333	02/23/2024	SOUTH COAST EMERGENCY VEH SVC	Accounts Payable Check	79.77
177334	02/23/2024	SOUZA CONSTRUCTION, INC.	Accounts Payable Check	1,259,482.73
177335	02/23/2024	SPECIALIZED EQUIPMENT REPAIR	Accounts Payable Check	2,210.91
177336	02/23/2024	JENNIFER L. SPOTTEN	Accounts Payable Check	759.00
177337	02/23/2024	DANE J. STOVER	Accounts Payable Check	72.00
177338	02/23/2024	SUNRUN INSTALLATION SERVICES	Accounts Payable Check	472.20
177339	02/23/2024	SUPERION, LLC	Accounts Payable Check	1,050.00
177340	02/23/2024	SWCA, INC.	Accounts Payable Check	2,259.25
177341	02/23/2024	TELEWORX, LLC	Accounts Payable Check	64,550.00
177342	02/23/2024	TESCO CONTROLS, LLC	Accounts Payable Check	900.00
177343	02/23/2024	THOMSON REUTERS - WEST	Accounts Payable Check	201.99
177349	02/23/2024	U.S. BANK	Accounts Payable Check	49,361.72
177350	02/23/2024	VERDIN	Accounts Payable Check	13,313.52
177351	02/23/2024	VERIZON WIRELESS	Accounts Payable Check	399.39
177352	02/23/2024	VERIZON WIRELESS-VSAT	Accounts Payable Check	135.00
177353	02/23/2024	VISIT SLO CAL	Accounts Payable Check	72,352.10
177354	02/23/2024	WALLACE GROUP	Accounts Payable Check	6,525.00
177355	02/23/2024	YEH AND ASSOCIATES, INC.	Accounts Payable Check	1,212.50
177356	02/23/2024	ZOOM IMAGING SOLUTIONS, INC.	Accounts Payable Check	988.64
5067	02/29/2024	ANTHEM BLUE CROSS HSA	Payroll Vendor Payment	13,536.67
177357	02/29/2024	ATASCADERO PROF. FIREFIGHTERS	Payroll Vendor Payment	1,151.80
177358	02/29/2024	EMPOWER ANNUITY INS CO	Payroll Vendor Payment	8,117.78
177359	02/29/2024	IAFF MERP	Payroll Vendor Payment	1,900.00
177360	02/29/2024	MISSIONSQUARE	Payroll Vendor Payment	8,579.49
177361	02/29/2024	NATIONWIDE RETIREMENT SOLUTION	Payroll Vendor Payment	671.16

ITEM NUMBER: A-3 DATE: 03/26/24



# Atascadero City Council

## December 2023

## Staff Report - City Treasurer

## **December 2023 Investment Report**

## **RECOMMENDATION:**

Council receive and file the City Treasurer's report for quarter ending December 31, 2023.

## **REPORT IN BRIEF:**

	_	_
Cach	and	Investments
Casii	anu	1111463111161113

Checking \$	12,010,803	
Zoo Credit Card Deposit Account	24,972	
Certificates of Deposit	19,358,838	
Government Securities	21,494,407	
Supranational Securities	2,010,540	
Municipal Securities	8,510,744	
LAIF	9,614,315	
Cash with Fiscal Agents	2,207,103	
Cash in Banks at December 31, 2023		\$ 75,231,722
Deposits in Transit		90,477
Timing Differences		 (3,115,591)
Cash and Investments at December 31, 2023		\$ 72,206,608

## **Investment Activity**

#### **Securities Purchased:**

Purchase Date	Description	Type	Cost	Maturity Date
10/04/23	Investar Bank Baton Rouge, LA	Certificate of Deposit	\$ 248,000	10/03/25
10/20/23	Federal Agricultural Mtge Corp CUSIP #31422XR95	Government Security	481,449	12/02/27
10/25/23	First Foundation Bank Irvine, CA	Certificate of Deposit	227,624	01/19/27
10/25/23	Federal Farm Credit Bank CUSIP #3133ELV92	Government Security	430,973	07/20/27
10/25/23	Federal Home Loan Bank CUSIP #3130ALXQ9	Government Security	502,996	10/23/28
10/26/23	Southern First Bank Greensville, SC	Certificate of Deposit	244,000	10/17/28
10/27/23	Iowa State Bank Clarksville, IA	Certificate of Deposit	249,000	10/27/28

ITEM NUMBER: DATE:

A-3 03/26/24

## **Investment Activity (continued)**

## **Securities Purchased (continued):**

Purchase Date	Description	Туре	Cost	Maturity Date
11/03/23	Bridgewater Bank St. Louis Pk, MN	Certificate of Deposit	\$ 248,000	08/03/26
11/08/23	BMO Harris Bank Chicago, IL	Certificate of Deposit	218,039	06/24/25
11/08/23	Goldman Sachs Bank New York, NY	Certificate of Deposit	237,342	08/12/25
11/08/23	Federal Agricultural Mtge Corp CUSIP #31424WAN2	Government Security	704,349	10/13/26
11/14/23	Wells Fargo Bank Sioux Falls, SD	Certificate of Deposit	248,000	11/14/28
12/01/23	Sulphur Springs, CA CUSIP #865485EL6	Municipal Security	97,400	12/01/28
12/12/23	Federal Agricultural Mtge Corp CUSIP #31424WCR1	Government Security	751,385	12/04/28
12/12/23	Federal Home Loan Bank CUSIP #3130AFFX0	Government Security	477,129	11/16/28

## **Securities Matured:**

Maturity Date	Description	Туре	Ori	ginal Cost	Amo	unt Matured
10/13/23	Luther Burbank Savings Santa Rosa, CA	Certificate of Deposit	\$	240,000	\$	240,000
11/06/23	Federal Farm Credit Bank CUSIP #3133EJQ85	Government Security		499,805		500,000
11/06/23	Morgan Stanley Private Bank New York, NY	Certificate of Deposit		245,000		245,000
12/08/23	Federal Home Loan Bank CUSIP #3130AAHE1	Government Security		688,390		640,000

## **Securities Sold Prior to Maturity:**

None

## Other Reportable Activities:

None

ITEM NUMBER: DATE:

A-3 03/26/24

## Treasurer's Report

## Cash & Investments Activity Summary

for the quarter ending December 31, 2023

	CHECKING ACCOUNTS	 NVESTMENTS	FISCAL AGENT		TOTALS
Balance per Banks at					
October 1, 2023	\$ 5,870,629	\$ 63,712,481	\$ 2,813,153	Ç	72,396,263
Receipts	15,717,471	193,260	30,381		15,941,112
Recognition of Premiums &					
Discounts	-	42,417	-		42,417
Disbursements	(12,511,639)	-	(636,431)		(13,148,070)
Transfers In	8,325,000	5,365,686	-		13,690,686
Transfers Out	(5,365,686)	(8,325,000)			(13,690,686)
Balance per Banks at					
December 31, 2023	\$ 12,035,775	\$ 60,988,844	\$ 2,207,103		75,231,722
Deposits in Transit					90,477
Timing Differences					(3,115,591)
Adjusted Treasurer's Balance				\$	72,206,608

ITEM NUMBER: DATE:

A-3 03/26/24

MATURITY DESCRIPTION **PURCHASE** INVESTMENT INVESTMENT STATED FACE PREMIUM/ COST OF MARKET UNREALIZED (ISSUER) (DISCOUNT) DATE DATE TYPE RATING % RATE YIELD VALUE INVESTMENT VALUE GAIN / (LOSS) **Funds Managed by City** Local Agency Invest. Fund (LAIF) n/a 3.93% 9,614,315 \$ 9,614,315 \$ 9,552,237 (62,078)n/a State Investment Fund n/a n/a n/a **Broker Money Market** n/a n/a Money Fund n/a n/a Vary n/a 01/30/24 **First Premier Bank** 01/30/19 Certificate of Deposit n/a 2.95% 2.95% 245,000 n/a 245,000 244,449 (551)Sioux Falls, SD 02/22/24 **Bank of Delight** 02/22/19 n/a 2.85% 2.85% 245,000 Certificate of Deposit 245,000 n/a 244,143 (858)Delight, AR 03/07/19 (283)749,717 746,025 03/08/24 **Federal Home Loan Bank Government Security** Aaa 2.38% 2.58% 750,000 (3,692)CUSIP #3130AB3H7 03/27/24 First National Bank 03/27/19 Certificate of Deposit n/a 2.75% 2.75% 245,000 n/a 245,000 243,483 (1,517)East Lansing, MI 04/26/24 Mainstreet Bank 05/01/19 Certificate of Deposit n/a 2.60% 2.60% 245,000 n/a 245,000 242,930 (2,070)Fairfax, VA 05/13/24 **Federal Farm Credit Bank** 05/13/19 **Government Security** Aaa 2.31% 2.32% 500,000 (13)499,987 494,885 (5,102)CUSIP #3133EKLB0 05/16/24 **Enterprise Bank** 05/16/19 Certificate of Deposit n/a 2.60% 2.60% 245,000 n/a 245,000 242,609 (2,391)Allison Park, PA 06/01/24 **Tulare County Pension Bond** 09/28/20 Municipal Security Α1 3.56% 0.79% 120,000 1,362 121,362 119,056 (2,306)CUSIP #899154AW8 06/13/24 **US Treasury Bills** 09/26/23 F-1+ 0.00% 5.25% 100,000 (2,313)97.687 97,713 26 **Government Security** (Aaa equivalent) CUSIP #912797FS1 06/26/24 Commerce Bank 06/26/19 Certificate of Deposit n/a 2.30% 2.30% 245,000 n/a 245,000 241,702 (3,298)Geneva, MN 07/23/24 **BankUnited** 07/24/23 n/a 5.30% 237,000 237.156 Certificate of Deposit 5.30% 237,000 n/a 156 Miami Lakes, FL 07/26/24 **Abacus Federal Savings** 07/26/19 Certificate of Deposit n/a 2.00% 2.00% 245,000 245,000 240,717 (4,283)n/a New York, NY 08/01/24 **Federal Farm Credit Bank** 07/24/19 **Government Security** Aaa 3.25% 1.92% 427,000 3,269 430,269 422,465 (7,804)**CUSIP 3133EJM55** 08/19/24 **CF Bank** 08/19/19 Certificate of Deposit n/a 1.85% 1.85% 245,000 n/a 245,000 240,002 (4,998)Worthington, OH **Genoa Banking Company** 08/28/24 08/28/19 Certificate of Deposit n/a 1.80% 1.80% 245,000 n/a 245,000 239,723 (5,277)Genoa, OH 08/28/24 Int'l Bank for Recon & Develop 10/18/19 Supranational Security 1.50% 1.62% 500.000 (386)499.614 488.500 Aaa (11,114)CUSIP #459056HV2

ITEM NUMBER: DATE:

MATURITY DATE	DESCRIPTION (ISSUER)	PURCHASE DATE	INVESTMENT TYPE	INVESTMENT RATING	STATED % RATE	YIELD	FACE VALUE	PREMIUM/ (DISCOUNT)	COST OF INVESTMENT	MARKET VALUE	UNREALIZED GAIN / (LOSS)
08/30/24	Preferred Bank Los Angeles, CA	08/30/19	Certificate of Deposit	n/a	1.85%	1.85%	\$ 245,000	n/a	\$ 245,000	\$ 239,794	\$ (5,206)
09/10/24	Peoples Bank Rock Valley, IA	03/23/20	Certificate of Deposit	n/a	1.50%	1.50%	100,000	n/a	100,000	97,531	(2,469)
09/20/24	<b>Bank Deerfield</b> Deerfield, WI	09/20/19	Certificate of Deposit	n/a	1.70%	1.70%	245,000	n/a	245,000	239,054	(5,946)
09/25/24	<b>Grand River Bank</b> Grandville, MI	03/25/20	Certificate of Deposit	n/a	1.00%	1.00%	245,000	n/a	245,000	237,697	(7,303)
10/15/24	Federal National Mortgage Assn CUSIP #3135G0W66	03/13/20	Government Security	Aaa	1.63%	0.81%	500,000	3,210	503,210	487,260	(15,950)
11/08/24	Raymond James Bank St. Petersburg, FL	11/08/19	Certificate of Deposit	n/a	1.80%	1.80%	245,000	n/a	245,000	238,174	(6,826)
11/18/24	Federal Farm Credit Bank CUSIP #3133ENZ94	11/23/22	Government Security	Aaa	4.50%	4.70%	400,000	(714)	399,286	398,528	(758)
12/13/24	Federal Home Loan Bank CUSIP #3130A3GE8	03/13/20	Government Security	Aaa	2.75%	0.84%	500,000	9,046	509,046	490,455	(18,591)
01/15/25	Int'l Bank for Recon & Develop CUSIP #459058HT3	01/16/20	Supranational Security	Aaa	1.63%	1.66%	500,000	(201)	499,799	484,120	(15,679)
01/20/25	<b>Live Oak Banking Company</b> Wilmington, NC	01/24/20	Certificate of Deposit	n/a	1.85%	1.85%	245,000	n/a	245,000	236,736	(8,264)
01/24/25	<b>Baycoast Bank</b> Swansea, MA	01/24/20	Certificate of Deposit	n/a	1.70%	1.70%	245,000	n/a	245,000	236,310	(8,690)
02/12/25	Federal Home Loan Mtge Corp CUSIP #3137EAEP0	03/13/20	Government Security	Aaa	1.50%	0.79%	500,000	3,951	503,951	482,705	(21,246)
03/03/25	Federal Farm Credit Bank CUSIP #3133ELQY3	03/04/20	Government Security	Aaa	1.21%	0.88%	500,000	1,900	501,900	481,205	(20,695)
03/26/25	<b>Evergreen Bank Group</b> Oak Brook, IL	03/26/20	Certificate of Deposit	n/a	1.00%	1.00%	245,000	n/a	245,000	233,024	(11,976)
03/27/25	Bank of Romney Romney, WV	03/27/20	Certificate of Deposit	n/a	1.15%	1.15%	245,000	n/a	245,000	233,446	(11,554)
03/27/25	<b>First Jackson Bank</b> Stevenson, AL	03/27/20	Certificate of Deposit	n/a	1.15%	1.15%	245,000	n/a	245,000	233,446	(11,554)
04/01/25	El Cajon Taxable Pension Obl CUSIP 282659AX9	01/27/21	Municipal Security	Aa	1.18%	0.70%	650,000	3,878	653,878	617,364	(36,515)
04/28/25	First National Bank McGregor, TX	04/28/20	Certificate of Deposit	n/a	1.35%	1.35%	245,000	n/a	245,000	233,407	(11,593)

ITEM NUMBER: DATE:

MATURITY DATE	DESCRIPTION (ISSUER)	PURCHASE DATE	INVESTMENT TYPE	INVESTMENT RATING	STATED % RATE	YIELD	FACE VALUE	PREMIUM/ (DISCOUNT)	COST OF INVESTMENT	MARKET VALUE	UNREALIZED GAIN / (LOSS)
04/29/25	Flagstar Bank Troy, MI	03/26/20	Certificate of Deposit	n/a	1.15%	1.15%	\$ 245,000	n/a	\$ 245,000	\$ 232,833	\$ (12,167)
05/01/25	Corona California Pension CUSIP #21969AAD4	04/12/23	Municipal Security	AA+	1.13%	4.50%	450,000	(19,369)	430,631	426,398	(4,234)
05/15/25	Tennessee Valley Authority CUSIP #880591EW8	11/09/22	Government Security	Aaa	0.75%	4.77%	205,000	(10,825)	194,175	194,440	265
06/24/25	BMO Harris Bank NA Chicago, IL	11/08/23	Certificate of Deposit	n/a	3.20%	3.20%	225,000	(6,354)	218,646	219,287	641
06/30/25	US Treasury Notes CUSIP #912828XZ8	04/13/22	Government Security	Aaa	2.75%	2.61%	500,000	974	500,974	487,755	(13,219)
07/01/25	Northern Calif Power Agency CUSIP #664845FN9	04/13/22	Municipal Security	Aa3	2.39%	3.04%	305,000	(2,892)	302,108	294,060	(8,048)
07/01/25	University of California CUSIP #91412GU94	10/22/20	Municipal Security	Aa2	3.06%	0.81%	300,000	10,084	310,084	292,743	(17,341)
08/12/25	<b>Goldman Sachs Bank</b> New York, NY	11/08/23	Certificate of Deposit	n/a	3.05%	5.16%	246,000	(7,967)	238,033	238,832	799
08/18/25	Federal National Mortgage Assn CUSIP #3136G4M75	01/09/22	Government Security	Aaa	0.52%	4.70%	280,000	(18,183)	261,817	262,886	1,069
08/20/25	Northeast Community Bank White Plains, NY	07/19/23	Certificate of Deposit	n/a	0.45%	4.99%	160,000	(11,411)	148,589	148,758	169
09/01/25	San Bernardino Successor Agency Swansea, MA	10/22/20	Municipal Security	Aa	4.00%	0.71%	175,000	9,550	184,550	177,590	(6,960)
09/12/25	Federal Home Loan Bank CUSIP #3130A6C70	10/04/22	Government Security	Aaa	2.63%	4.13%	570,000	(13,930)	556,070	553,248	(2,822)
10/01/25	Folsom Cordova School District CUSIP #34440PCN9	11/10/20	Municipal Security	Aa-	3.00%	1.00%	400,000	13,867	413,867	388,628	(25,239)
10/03/25	<b>Investar Bank</b> Baton Rouge, LA	10/04/23	Certificate of Deposit	n/a	5.35%	5.35%	248,000	n/a	248,000	250,016	2,016
11/07/25	Federal National Mortgage Assn CUSIP #3135G06G3	12/14/20	Government Security	Aaa	0.50%	0.42%	500,000	738	500,738	465,725	(35,013)
11/15/25	<b>Tulare Sewer Revenue</b> CUSIP 899124MF5	12/11/20	Municipal Security	Aa	1.46%	0.58%	400,000	6,497	406,497	375,600	(30,897)
12/11/25	BMW Bank North America Salt Lake City, UT	12/11/20	Certificate of Deposit	n/a	0.50%	0.50%	245,000	n/a	245,000	225,574	(19,426)
12/18/25	Third Federal Savings & Loan Cleveland, OH	12/18/20	Certificate of Deposit	n/a	1.46%	1.46%	245,000	n/a	245,000	225,194	(19,806)

ITEM NUMBER: DATE:

MATURITY DATE	DESCRIPTION (ISSUER)	PURCHASE DATE	INVESTMENT TYPE	INVESTMENT RATING	STATED % RATE	YIELD	FACE VALUE	PREMIUM/ (DISCOUNT)	COST OF INVESTMENT	MARKET VALUE	UNREALIZED GAIN / (LOSS)
12/29/25	American Nat'l Bank Baxter, MN	09/29/23	Certificate of Deposit	n/a	5.00%	5.00%	\$ 248,000	n/a	\$ 248,000	\$ 249,084	\$ 1,084
01/15/26	<b>First Reliance Bank</b> Florence, SC	01/15/21	Certificate of Deposit	n/a	0.30%	0.30%	245,000	n/a	245,000	223,648	(21,352)
01/22/26	ConnectOne Bank Englewood Cliffs, NJ	01/22/21	Certificate of Deposit	n/a	0.45%	0.45%	245,000	n/a	245,000	224,165	(20,835)
01/22/26	<b>Luana Savings Bank</b> Luana, IA	01/22/21	Certificate of Deposit	n/a	0.40%	0.40%	245,000	n/a	245,000	224,114	(20,886)
02/09/26	First United Bank & Trust Durant, OK	03/16/23	Certificate of Deposit	n/a	4.25%	4.81%	120,000	(1,348)	118,652	118,709	57
02/11/26	Ind'l & Com'l Bank of China New York, NY	02/22/21	Certificate of Deposit	n/a	0.45%	0.45%	245,000	n/a	245,000	223,788	(21,212)
02/24/26	<b>Eaglebank</b> Bethesda, MD	03/16/23	Certificate of Deposit	n/a	4.25%	4.25%	244,000	n/a	244,000	241,196	(2,804)
03/02/26	Federal Farm Credit Bank CUSIP #3133EFH91	03/03/21	Government Security	Aaa	2.22%	0.75%	876,000	27,644	903,644	840,855	(62,789)
03/27/26	Federal Agriculture Mtge Corp CUSIP #31422XDX7	03/30/21	Government Security	n/a	0.83%	0.87%	500,000	(421)	499,579	463,980	(35,599)
04/23/26	<b>Malaga Bank</b> Palos Verdes Peninsula, CA	04/23/21	Certificate of Deposit	n/a	0.55%	0.55%	245,000	n/a	245,000	222,127	(22,873)
04/24/26	Federal National Mortgage Assn CUSIP #3135G0K36	04/26/21	Government Security	Aaa	2.13%	0.77%	500,000	15,535	515,535	477,755	(37,780)
05/19/26	Eaglemark Savings Bank Reno, NV	05/19/21	Certificate of Deposit	n/a	0.70%	0.70%	245,000	n/a	245,000	222,413	(22,587)
05/31/26	US Treasury Notes CUSIP #91282CCF6	11/23/22	Government Security	Aaa	0.75%	4.15%	500,000	(38,660)	461,340	461,545	205
06/01/26	Golden St TOB CUSIP #38122NC59	05/10/23	Municipal Security	А	2.16%	4.52%	150,000	(8,023)	141,977	139,905	(2,072)
06/05/26	Enterprise Bank Omaha, NE	09/27/23	Certificate of Deposit	n/a	0.85%	4.99%	249,000	(23,570)	225,430	226,279	849
06/24/26	First Financial Bank Dakota Dunes, SD	09/27/23	Certificate of Deposit	n/a	3.15%	5.11%	249,000	(11,351)	237,649	239,167	1,518
06/30/26	UBS Bank USA Salt Lake City, UT	05/19/21	Certificate of Deposit	n/a	0.90%	0.90%	245,000	n/a	245,000	222,315	(22,685)
07/01/26	<b>New York Community Bank</b> Hicksville, NY	06/29/21	Certificate of Deposit	n/a	0.85%	0.85%	245,000	n/a	245,000	222,225	(22,775)

## City of Atascadero Investment Report

December 31, 2023

ITEM NUMBER: DATE:

MATURITY DATE	DESCRIPTION (ISSUER)	PURCHASE DATE	INVESTMENT TYPE	INVESTMENT RATING	STATED % RATE	YIELD	FACE VALUE	PREMIUM/ (DISCOUNT)	COST OF INVESTMENT	MARKET VALUE	UNREALIZED GAIN / (LOSS)
07/22/26	Toyota Financial Savings Bank Henderson, NV	07/22/21	Certificate of Deposit	n/a	0.95%	0.95%	\$ 245,000	n/a	\$ 245,000	\$ 222,208	\$ (22,792)
08/01/26	Rancho Adobe Fire Protection CUSIP #752096AE7	10/14/21	Municipal Security	Aa	1.43%	1.25%	260,000	1,186	261,186	240,040	(21,146)
08/03/26	Bridgewater Bank St. Louis Pk, MN	11/03/23	Certificate of Deposit	n/a	5.15%	5.15%	248,000	n/a	248,000	249,791	1,791
08/13/26	<b>Synchrony Bank</b> Draper, UT	08/13/21	Certificate of Deposit	n/a	0.90%	0.90%	245,000	n/a	245,000	221,358	(23,643)
09/24/26	Federal National Mortgage Assn CUSIP #3135G0Q22	09/24/21	Government Security	Aaa	1.88%	0.80%	500,000	14,549	514,549	471,585	(42,964)
09/29/26	First Bank Richmond Richmond, IN	09/29/21	Certificate of Deposit	n/a	0.55%	0.55%	245,000	n/a	245,000	218,040	(26,960)
10/01/26	California Infrastructure Bonds CUSIP #13034AL73	10/05/22	Municipal Security	AAA	1.04%	4.69%	155,000	(14,473)	140,527	141,183	656
10/01/26	Manteca Redevelopment Bonds CUSIP #56453RBA1	10/05/22	Municipal Security	AA	2.04%	4.81%	115,000	(8,121)	106,879	106,940	61
10/13/26	Federal Agricultural Mtge Corp CUSIP #31424WAN2	11/08/23	Government Security	n/a	5.00%	4.77%	700,000	4,104	704,104	715,120	11,016
10/31/26	US Treasury Notes CUSIP #912828YQ7	11/23/22	Government Security	Aaa	1.63%	4.07%	250,000	(16,209)	233,791	234,053	262
11/17/26	Capital One Bank Glen Allen, VA	11/17/21	Certificate of Deposit	n/a	1.10%	1.10%	245,000	n/a	245,000	220,275	(24,725)
11/17/26	<b>Capital One National</b> McLean, VA	11/17/21	Certificate of Deposit	n/a	1.10%	1.10%	245,000	n/a	245,000	220,275	(24,725)
11/17/26	Federal Agricultural Mtge Corp CUSIP #31422XPSS	09/27/23	Government Security	n/a	1.15%	4.86%	500,000	(49,297)	450,703	459,915	9,212
12/21/26	Federal Home Loan Bank CUSIP #3130AQF65	12/30/21	Government Security	Aaa	1.25%	1.26%	500,000	(108)	499,892	459,685	(40,207)
12/28/26	Federal Farm Credit Bank CUSIP #3133EJ4E6	01/18/22	Government Security	Aaa	3.13%	1.58%	200,000	8,987	208,987	194,696	(14,291)
12/31/26	<b>Bank Kremlin</b> Kremlin, OK	12/31/21	Certificate of Deposit	n/a	1.05%	1.05%	245,000	n/a	245,000	218,692	(26,308)
01/15/27	San Joaquin Hills Trans Agency CUSIP # 798111HF0	01/19/22	Municipal Security	A2	2.15%	1.88%	500,000	3,950	503,950	464,395	(39,555)
01/19/27	First Foundation Bank Irvine, CA	10/25/23	Certificate of Deposit	n/a	4.70%	5.05%	230,000	(2,253)	227,747	228,659	912

ITEM NUMBER: DATE:

MATURITY DATE	DESCRIPTION (ISSUER)	PURCHASE DATE	INVESTMENT TYPE	INVESTMENT RATING	STATED % RATE	YIELD	FACE VALUE	PREMIUM/ (DISCOUNT)	COST OF INVESTMENT	MARKET VALUE	UNREALIZED GAIN / (LOSS)
02/10/27	Federal Agriculture Mtge Corp CUSIP #31422XTX0	02/17/22	Government Security	n/a	1.60%	1.96%	\$ 550,000	\$ (5,959)	\$ 544,041	\$ 511,709	\$ (32,332)
02/17/27	<b>Beal Bank USA</b> Las Vegas, NV	02/23/22	Certificate of Deposit	n/a	1.90%	1.90%	245,000	n/a	245,000	224,026	(20,974)
02/23/27	Sallie Mae Bank Salt Lake City, UT	10/13/22	Certificate of Deposit	n/a	2.20%	4.17%	184,000	(10,626)	173,374	169,746	(3,628)
03/01/27	Sonoma Marin Area Rail Transit CUSIP #835588BA1	12/07/22	Municipal Security	AA	1.73%	4.45%	500,000	(39,763)	460,237	460,525	288
03/12/27	Federal Home Loan Bank CUSIP #3130A3DU5	03/17/22	Government Security	Aaa	3.00%	2.20%	500,000	12,275	512,275	483,615	(28,660)
03/16/27	American Express Nat'l Bank Sandy, UT	03/16/22	Certificate of Deposit	n/a	2.00%	2.00%	245,000	n/a	245,000	224,349	(20,651)
03/17/27	<b>Beal Bank</b> Plano, TX	03/23/22	Certificate of Deposit	n/a	2.00%	2.00%	245,000	n/a	245,000	223,266	(21,734)
04/14/27	<b>Comenity Capital Bank</b> Draper, UT	04/14/22	Certificate of Deposit	n/a	2.65%	2.65%	245,000	n/a	245,000	228,663	(16,337)
04/30/27	US Treasury Notes CUSIP # 91282CEN7	01/18/23	Government Security	Aaa	2.75%	3.64%	1,000,000	(27,784)	972,216	961,910	(10,306)
05/01/27	LA Unified School District CUSIP # 544646A77	05/11/22	Municipal Security	Aa3	5.72%	3.81%	500,000	29,740	529,740	512,905	(16,835)
05/15/27	US Treasury Notes CUSIP #912828X88	05/24/22	Government Security	Aaa	2.38%	2.87%	500,000	(7,794)	492,206	474,905	(17,301)
06/09/27	Federal Home Loan Bank CUSIP #3130A5JU4	06/22/22	Government Security	Aaa	3.04%	3.43%	200,000	(2,484)	197,516	193,716	(3,800)
06/11/27	Federal Home Loan Bank CUSIP #3130ASGU7	06/22/22	Government Security	Aaa	3.50%	3.41%	200,000	615	200,615	196,502	(4,113)
06/15/27	Federal Farm Credit Bank CUSIP #3133EHNR0	06/22/22	Government Security	Aaa	2.58%	3.43%	480,000	(13,128)	466,872	457,392	(9,480)
07/01/27	Sequoia CA Union High CUSIP #817409N50	05/10/23	Municipal Security	AA1	1.95%	4.20%	350,000	(25,348)	324,652	323,586	(1,067)
07/16/27	Federal Farm Credit Bank CUSIP #3133EAXTO	07/26/22	Government Security	Aaa	2.75%	2.98%	135,000	(1,027)	133,973	129,260	(4,713)
07/20/27	Federal Farm Credit Bank CUSIP #3133ELV92	10/25/23	Government Security	Aaa	0.77%	4.86%	500,000	(65,923)	434,077	445,935	11,858
08/01/27	Corona Norco Ca Unif Sch Dist CUSIP # 219764SB4	08/04/22	Municipal Security	AA-	2.30%	3.63%	250,000	(11,094)	238,906	230,880	(8,026)

ITEM NUMBER: DATE:

MATURITY DATE	DESCRIPTION (ISSUER)	PURCHASE DATE	INVESTMENT TYPE	INVESTMENT RATING	STATED % RATE	YIELD	FACE VALUE	PREMIUM/ (DISCOUNT)	COST OF INVESTMENT	MARKET VALUE	UNREALIZED GAIN / (LOSS)
08/01/27	Escondido CA Unif Sch Dist CUSIP # 2963871UV7	08/05/22	Municipal Security	AA2	1.13%	3.53%	\$ 100,000	\$ (8,006)	\$ 91,994	\$ 89,313	\$ (2,681)
08/01/27	Martinez CA Uni Sch Dist CUSIP # 573428MN6	08/04/22	Municipal Security	AA	1.26%	3.43%	250,000	(18,117)	231,883	224,348	(7,536)
08/01/27	San Marcos CA Uni Sch Dist CUSIP # 798755GC2	08/05/22	Municipal Security	AA	2.31%	3.68%	185,000	(8,421)	176,579	172,394	(4,185)
08/01/27	Southwestern Comm College CUSIP # 845389LS2	08/04/22	Municipal Security	AA-	1.53%	3.53%	155,000	(10,330)	144,670	140,467	(4,203)
08/26/27	Federal Agriculture Mtge Corp CUSIP #31422XF23	09/02/22	Government Security	n/a	3.20%	3.49%	500,000	(4,936)	495,064	485,225	(9,839)
09/15/27	<b>Luminate Bank</b> Minnetonka, MN	09/15/22	Certificate of Deposit	n/a	3.40%	3.40%	245,000	n/a	245,000	233,679	(11,321)
09/15/27	<b>Ponce de Leon Fed Bank</b> Bronx, NY	09/15/22	Certificate of Deposit	n/a	3.50%	3.50%	245,000	n/a	245,000	234,512	(10,488)
09/15/27	University of Pittsburgh CUSIP # 798755GC2	09/15/22	Municipal Security	AA+	3.18%	3.81%	500,000	(10,813)	489,187	479,835	(9,352)
10/08/27	Federal National Mortgage Assn CUSIP #3135G05Y5	10/12/22	Government Security	Aaa	0.75%	4.12%	1,000,000	(116,658)	883,342	887,800	4,458
10/31/27	US Treasury Notes CUSIP # 91282CAU5	11/09/22	Government Security	Aaa	0.50%	4.31%	600,000	(80,071)	519,929	527,460	7,531
11/15/27	Tulare CA Sewer Rev CUSIP #899124MH1	04/12/23	Municipal Security	AA	1.93%	4.47%	325,000	(29,091)	295,909	294,463	(1,446)
11/15/27	US Treasury Notes CUSIP # 9128283F5	12/07/22	Government Security	Aaa	2.25%	3.79%	500,000	(27,468)	472,532	470,115	(2,417)
12/01/27	Federal Agricultural Mtge Corp CUSIP #31422XR95	10/20/23	Government Security	n/a	4.03%	5.04%	500,000	(17,749)	482,251	501,315	19,064
12/15/27	Forbright Bank Potomac, MD	12/15/22	Certificate of Deposit	n/a	4.00%	4.00%	245,000	n/a	245,000	238,718	(6,282)
12/16/27	<b>Community West Bank NA</b> Goleta, CA	12/16/22	Certificate of Deposit	n/a	4.00%	4.00%	245,000	n/a	245,000	238,721	(6,279)
01/12/28	Inter-American Dev Bank CUSIP # 4581X0EH7	01/19/23	Supranational Security	Aaa	4.00%	3.70%	1,000,000	11,127	1,011,127	998,220	(12,907)
02/10/28	First National Bk of Michigan Kalamazoo, MI	02/10/23	Certificate of Deposit	n/a	3.70%	3.70%	249,000	n/a	249,000	240,056	(8,944)
02/15/28	Belmont Bank & Trust Chicago, IL	02/15/23	Certificate of Deposit	n/a	3.75%	3.75%	249,000	n/a	249,000	240,539	(8,461)

ITEM NUMBER: DATE:

A-3 03/26/24

MATURITY DESCRIPTION **PURCHASE** INVESTMENT INVESTMENT STATED FACE PREMIUM/ COST OF MARKET UNREALIZED (DISCOUNT) DATE (ISSUER) DATE TYPE RATING % RATE YIELD VALUE INVESTMENT VALUE GAIN / (LOSS) 02/15/28 **US Treasury Notes** 02/01/23 **Government Security** Aaa 2.75% 3.64% \$ 500,000 \$ (16,982)\$ 483,018 \$ 477,950 \$ (5,068)CUSIP # 9128283W8 02/17/23 Certificate of Deposit 02/17/28 Vision Bank n/a 3.75% 3.75% 249,000 n/a 249,000 240,546 (8,454)St. Louis, MN 03/10/28 **Federal Home Loan Bank** 03/15/23 **Government Security** Aaa 4.50% 3.90% 600,000 13,861 613,861 614,190 329 CUSIP # 3130ATS57 03/17/28 **Affinity Bank** 03/17/23 Certificate of Deposit n/a 4.90% 4.90% 245,000 n/a 245,000 247,560 2,560 Covington, GA 03/20/28 **Bank Five Nine** 03/20/23 Certificate of Deposit n/a 4.65% 4.65% 245,000 n/a 245,000 245,245 245 Oconomowoc, WI 04/01/28 California State Bonds-Taxable 04/12/23 **Municipal Security** AA 3.50% 3.98% 150,000 (2,769)147.231 145,353 (1,878)CUSIP #13063DGC6 04/01/28 California State Bonds-GO 04/12/23 Municipal Security AA 3.50% 3.98% 525,000 (9,690)515,310 508,736 (6,575)CUSIP #13063DGC6 **Morgan Stanley Bank** 09/28/23 Certificate of Deposit n/a 4.65% 4.69% 244,000 (361)243,639 244,320 681 04/06/28 Salt Lake City, UT 05/12/28 **Central Bank** 05/12/23 Certificate of Deposit n/a 3.85% 3.85% 249,000 n/a 249,000 243,360 (5,640)Little Rock, AR 05/16/28 **CIBC Bank** 05/16/23 Certificate of Deposit n/a 4.35% 4.35% 244,000 n/a 244,000 241,860 (2,140)Chicago, IL 05/16/28 **Univest Bank & Trust** 05/16/23 Certificate of Deposit n/a 4.40% 4.40% 249,000 n/a 249,000 247,332 (1,668)Souderton, PA **Idaho First Bank** 05/30/28 05/30/23 Certificate of Deposit n/a 4.20% 4.20% 245,000 n/a 245,000 250,005 5,005 McCall, ID 05/31/28 **Customers Bank** 05/31/23 Certificate of Deposit n/a 4.45% 4.45% 244,000 n/a 244,000 248,841 4,841 Phoenixville, PA 06/20/23 06/09/28 **Federal Home Loan Bank Government Security** AA+ 3.25% 4.03% 170,000 (5,324)164,676 165,286 610 CUSIP #3130AEB25 06/30/28 **Federal Home Loan Bank** 08/03/23 **Government Security** Aaa 4.00% 4.33% 500,000 (6,670)493,330 502,100 8,770 CUSIP #3130AWN63 **HSBC Bank USA** 07/06/28 07/18/23 Certificate of Deposit n/a 3.30% 4.57% 249,000 (12,920)236,080 235,950 (130)McLean, VA 07/26/28 **Park State Bank** 07/26/23 Certificate of Deposit n/a 4.45% 4.45% 249,000 n/a 249,000 248,480 (520)Duluth, MN 07/31/28 **Medallion Bank** 07/31/23 Certificate of Deposit n/a 4.40% 4.40% 249,000 n/a 249,000 248.011 (989)Salt Lake City, UT

ITEM NUMBER: DATE:

Col.	MATURITY DATE	DESCRIPTION (ISSUER)	PURCHASE DATE	INVESTMENT TYPE	INVESTMENT RATING	STATED % RATE	YIELD		FACE /ALUE	PREMIUM/ (DISCOUNT)	COST OF INVESTMENT	MARKET VALUE	UNREALIZED GAIN / (LOSS)
Example   N	08/01/28	•	08/16/23	Municipal Security	Aa1	4.90%	4.90%	\$	850,000	\$ (60,575)	\$ 789,425	\$ 806,506	\$ 17,081
Os/13/28   Os/13/28   Os/13/23   Certificate of Deposit   n/a   4.55%   4.55%   244,000   n/a   244,000   244,942   942   942   Os/13/23   Merrick Bank   Os/13/23   Certificate of Deposit   n/a   4.55%   4.55%   249,000   n/a   249,000   249,573   573   573   573   573   573   574   57	08/17/28	•	09/13/23	Certificate of Deposit	n/a	4.50%	4.50%		249,000	n/a	249,000	249,212	212
Draper, UT	09/05/28		09/07/23	Certificate of Deposit	n/a	4.55%	4.55%		244,000	n/a	244,000	244,959	959
South Jordan, UT	09/13/28	•	09/13/23	Certificate of Deposit	n/a	4.55%	4.55%		244,000	n/a	244,000	244,942	942
Mountain Grove, MO	09/21/28		09/21/23	Certificate of Deposit	n/a	4.50%	4.50%		249,000	n/a	249,000	249,573	573
Maple Lake, MN  10/17/28 Southern First Bank Greensville, SC  10/23/28 Federal Home Loan Bank CUSIP #3130AXI.Q9  10/27/28 lowa State Bank Clarksville, IA  11/14/28 Wells Fargo Bank Sioux Falls, SD  11/14/28 Federal Home Loan Bank CUSIP #3130AXI.C9  11/16/28 Federal Home Loan Bank Clarksville, IA  11/14/28 Wells Fargo Bank Sioux Falls, SD  11/14/28 Sulphur Springs CA Uni Sch District CUSIP #3130AFXO  12/01/28 Sulphur Springs CA Uni Sch District CUSIP #3130AFEXO  12/01/28 Federal Agricultural Mtge Corp CUSIP #31424WCR1  12/04/28 Federal Agricultural Mtge Corp CUSIP #31424WCR1  12/04/28 Federal Agricultural Mtge Corp CUSIP #31424WCR1	09/27/28	• .	09/27/23	Certificate of Deposit	n/a	4.50%	4.50%		249,000	n/a	249,000	249,637	637
Greensville, SC  10/23/28 Federal Home Loan Bank CUSIP #3130AXLQ9  10/27/28 Iowa State Bank Clarksville, IA  10/27/23 Certificate of Deposit n/a 4.70% 4.70% 249,000 n/a 249,000 252,120 3,120 11/14/28 Wells Fargo Bank Sioux Falls, SD  11/14/28 Federal Home Loan Bank CUSIP #3130AFFXO  12/01/28 Sulphur Springs CA Uni Sch District CUSIP #365485EL6  12/04/28 Federal Agricultural Mtge Corp CUSIP #31424WCR1	09/29/28		09/29/23	Certificate of Deposit	n/a	4.65%	4.65%		244,000	n/a	244,000	246,145	2,145
CUSIP #3130AXLQ9  10/27/28   lowa State Bank   Clarksville, IA   10/27/23   Certificate of Deposit   n/a   4.70%   4.70%   249,000   n/a   249,000   252,120   3,120    11/14/28   Wells Fargo Bank   Sioux Falls, SD   11/14/23   Certificate of Deposit   n/a   5.05%   5.05%   248,000   n/a   248,000   255,128   7,128    11/16/28   Federal Home Loan Bank   CUSIP #3130AFFXO   12/12/23   Government Security   Aaa   3.25%   4.29%   500,000   (22,633)   477,367   485,245   7,878    12/01/28   Sulphur Springs CA Uni Sch District   CUSIP #365485EL6   12/07/23   Municipal Security   A2   1.97%   4.58%   110,000   (12,475)   97,525   97,314   (211)    12/04/28   Federal Agricultural Mtge Corp   12/12/23   Government Security   n/a   4.38%   4.33%   750,000   1,386   751,386   763,673   12,287    CUSIP #31424WCR1	10/17/28		10/26/23	Certificate of Deposit	n/a	4.85%	4.85%		244,000	n/a	244,000	249,246	5,246
Clarksville, IA  11/14/28 Wells Fargo Bank Sioux Falls, SD  11/14/23 Certificate of Deposit n/a 5.05% 5.05% 248,000 n/a 248,000 255,128 7,128  11/16/28 Federal Home Loan Bank CUSIP #3130AFFX0  12/01/28 Sulphur Springs CA Uni Sch District CUSIP #865485EL6  12/04/28 Federal Agricultural Mtge Corp CUSIP #31424WCR1  12/12/23 Government Security n/a 4.38% 4.33% 750,000 1,386 751,386 763,673 12,287	10/23/28		10/25/23	Government Security	Aaa	5.03%	4.89%		500,000	2,908	502,908	522,955	20,047
Sioux Falls, SD  11/16/28 Federal Home Loan Bank CUSIP #3130AFFX0  12/01/28 Sulphur Springs CA Uni Sch District CUSIP #865485EL6  12/04/28 Federal Agricultural Mtge Corp CUSIP #31424WCR1  Sioux Falls, SD  4.29% 500,000 (22,633) 477,367 485,245 7,878 60	10/27/28		10/27/23	Certificate of Deposit	n/a	4.70%	4.70%		249,000	n/a	249,000	252,120	3,120
CUSIP #3130AFFX0  12/01/28 Sulphur Springs CA Uni Sch District 12/07/23 Municipal Security A2 1.97% 4.58% 110,000 (12,475) 97,525 97,314 (211) CUSIP #865485EL6  12/04/28 Federal Agricultural Mtge Corp CUSIP #31424WCR1  12/04/28 CUSIP #31424WCR1	11/14/28	•	11/14/23	Certificate of Deposit	n/a	5.05%	5.05%		248,000	n/a	248,000	255,128	7,128
CUSIP #865485EL6  12/04/28 Federal Agricultural Mtge Corp 12/12/23 Government Security n/a 4.38% 4.33% 750,000 1,386 751,386 763,673 12,287 CUSIP #31424WCR1	11/16/28		12/12/23	Government Security	Aaa	3.25%	4.29%		500,000	(22,633)	477,367	485,245	7,878
CUSIP #31424WCR1	12/01/28		12/07/23	Municipal Security	A2	1.97%	4.58%		110,000	(12,475)	97,525	97,314	(211)
Total Funds Managed by the City 61,734,315 (745,471) 60,988,844 59,649,639 (1,339,204)	12/04/28		12/12/23	Government Security	n/a	4.38%	4.33%		750,000	1,386	751,386	763,673	12,287
					Total Fund	ls Managed b	y the City	6	51,734,315	(745,471)	60,988,844	59,649,639	(1,339,204)

**ITEM NUMBER:** DATE:

A-3 03/26/24

City of Atascaucio
Investment Report
December 31, 2023

MATURITY DATE	DESCRIPTION (ISSUER)	PURCHASE DATE	INVESTMENT TYPE	INVESTMENT RATING	STATED % RATE	YIELD	_	FACE VALUE	PREMIUM/ (DISCOUNT)	COST OF	_	MARKET VALUE	UNREALIZED GAIN / (LOSS)
Funds Manag	ed by Fiscal Agent												
n/a	BNY Western Trust Hamilton Treas. Money	n/a	Treasury Fund	Aaa	n/a	2.80%	\$	1,437,881	n/a	\$ 1,437,881	\$	1,437,881	
n/a	BNY Western Trust Hamilton Treas. Money	n/a	Treasury Fund	Aaa	n/a	2.80%		769,222	n/a	769,222		769,222	
				Total Funds	Managed by	Fiscal Agent		2,207,103	n/a	2,207,103		2,207,103	
							\$	63,941,418	\$ (745,471)	\$ 63,195,947	\$	61,856,742	\$ (1,339,204)

Average Maturity of Total Portfolio 876 Days

Weighted Average Yield of Total Portfolio 3.12%

Certification:

It has been verified that this investment portfolio is in conformity with the City of Atascadero's investment policy, which was approved by the City Council on September 8, 2020.

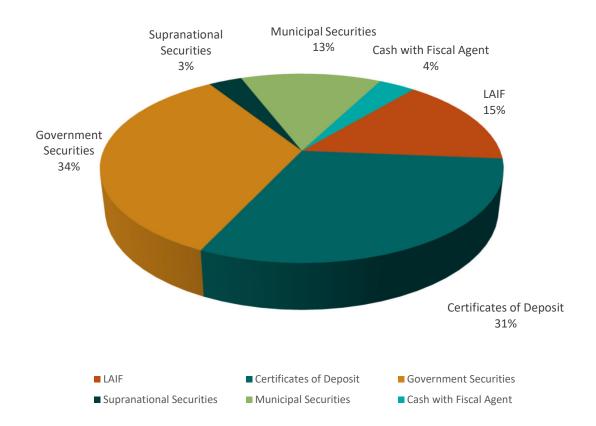
The City Treasurer certifies that there is sufficient liquidity to meet the City of Atascadero's estimated future expenditures for a period of six months,

Verified by: Jeri Rangel - Director of Administrative Services Approved by:

Page 30 of 112

## **City of Atascadero** Investments by Type

December 2023



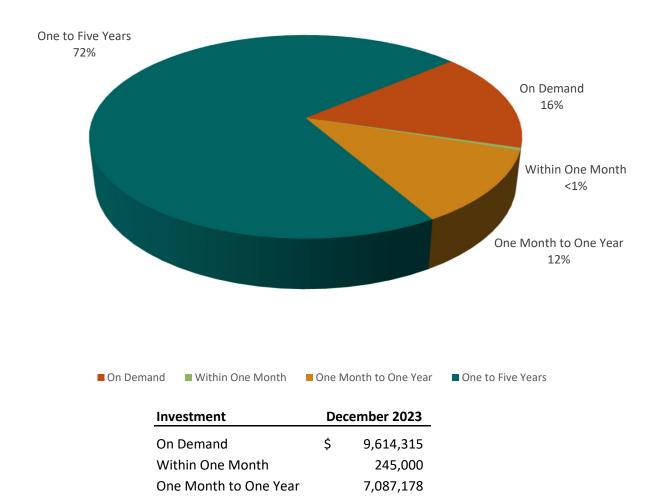
Investment	De	December 2023				
LAIF	\$	9,614,315				
Certificates of Deposit		19,358,838				
<b>Government Securities</b>		21,494,407				
Supranational Securities		2,010,540				
Municipal Securities		8,510,744				
Cash with Fiscal Agent		2,207,103				
	\$	63,195,947				

ITEM NUMBER: DATE:

A-3 03/26/24

Investments by Maturity \*

December 2023



44,042,351

60,988,844

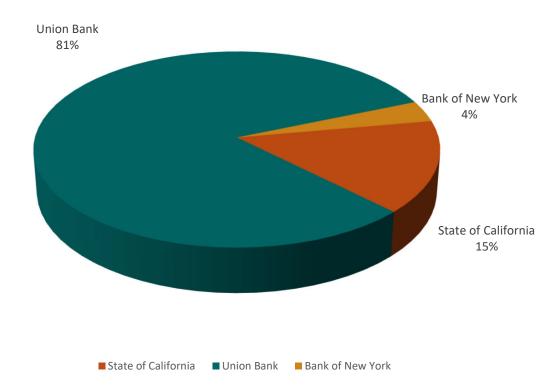
One to Five Years

<sup>\*</sup> Cash with fiscal agent is not included in the totals for this graph because the amounts are restricted based on bond covenants, and therefore, the City doesn't retain the option to liquefy these funds at will.

ITEM NUMBER: DATE: A-3 03/26/24

## Investments by Custodial Agent

December 2023

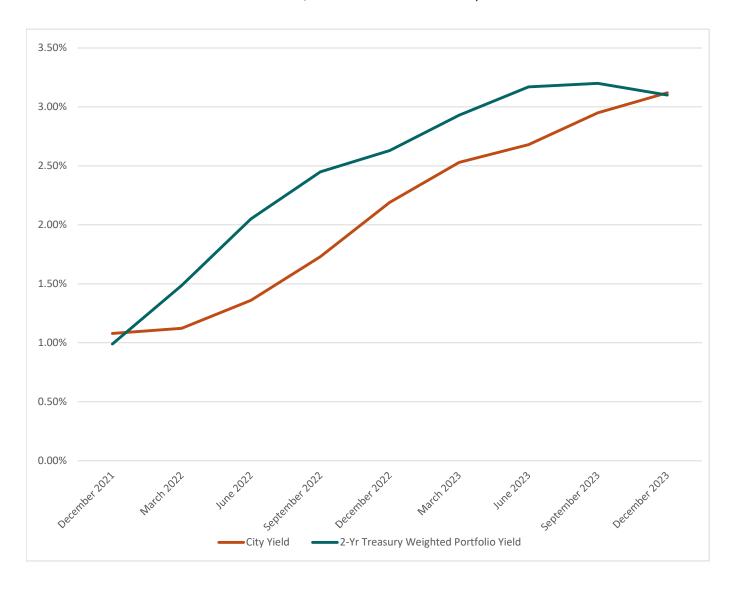


<b>Custodial Agent</b>	De	December 2023				
State of California	\$	9,614,315				
Union Bank		51,374,529				
Bank of New York		2,207,103				
	\$	63,195,947				

ITEM NUMBER: DATE: A-3 03/26/24

## Investment Yield vs. 2-Year Treasury Yield

For the Quarter Ended December 31, 2023



	City Yield	2-Yr Treasury Weighted Portfolio Yield
	City Held	
December 2021	1.08%	0.99%
March 2022	1.12%	1.49%
June 2022	1.36%	2.05%
September 2022	1.73%	2.45%
December 2022	2.19%	2.63%
March 2023	2.53%	2.93%
June 2023	2.68%	3.17%
September 2023	2.95%	3.20%
December 2023	3.12%	3.10%

ITEM NUMBER: A-4 DATE: 03/26/24



# Atascadero City Council

## Staff Report – Fire & Emergency Services

## Weed Abatement and Vegetation Management Services Contract Award

## **RECOMMENDATIONS:**

Council award a services contract agreement up to \$130,660 annually with Hansen Bros Custom Farming to provide weed abatement and vegetation management services for two years, with three optional annual extensions, for a total not to exceed of five years.

## **DISCUSSION:**

## Background

Fire & Emergency Services' mission, through its hazard reduction program, is to eliminate vegetative growth and/or refuse which may constitute a fire or life and safety hazard. The Atascadero Municipal Code, Section 6-13.03, addresses the abatement of vegetative growth and/or refuse, which constitute a hazard. To address this community safety issue, Fire & Emergency Services manages the weed abatement program, with a focus on education, outreach, and compliance prior to the fire season, which begins June 1. For those properties that have not complied with the required abatement of noxious weeds and/or refuse, the City utilizes a third-party contractor to bring the property into compliance. The City also utilizes the contractor to cut noxious weeds on City owned parcels, primarily in the public right of way. The current contract, with a term of two years with optional three annual extensions, expired December 31, 2023.

In addition to weed abatement, the scope of work will include vegetation management within the City owned riparian and creek areas, including Atascadero Creek (approximately 7 acres), swales, and drainage areas to maintain storm water systems, the perimeter of Atascadero Lake, and other City-owned properties. Vegetation management in these areas is regulated through the California Department of Fish and Wildlife and typically occurs from September 1 through October 31. Vegetation management includes the removal of the vegetative material (noxious weeds, tree trimmings, downed trees, etc.) that could negatively impact the flow of waterways and health of Atascadero Lake. Historically, this service has been provided by a third-party contractor with the resources, equipment, and training necessary to work within these areas. By utilizing a contactor, staff can focus on maintaining the parks, streets, and preparing the City's storm drain system for the rain season. By combining the weed abatement and vegetation management contracts, due to their similar scopes of work, the City is improving contract coordination and service delivery.

ITEM NUMBER: A-4 DATE: 03/26/24

## Analysis

Staff prepared a Request for Proposal (RFP) and solicited proposals in February 2024. Staff received 3 proposals from qualified contractors. Proposals were individually reviewed and scored by a technical selection committee that considered experience with similar services, responsiveness to City needs, experience, and other factors. Of particular importance to staff was the capability to complete weed abatement on private and public properties ahead of the annual deadlines. After evaluating all proposals, the selection committee agreed that Hansen Bros Custom Farming submitted the proposal that best combined qualifications and value to the City.

## **FISCAL IMPACT:**

Award of this contract will expend up to \$130,660 annually in budgeted funds for weed abatement and vegetation management contract services. Under the weed abatement program, the City recovers 100% of the costs incurred for abating private properties. The cost of weed abatement on private properties is recouped by means of a property tax assessment which includes the contractor fees, 166% administrative fee, and a flat fee of \$282 for each parcel.

ESTIMATED EXPENDITURES					
Weed Abatement (Fire Department)	\$75,660				
Vegetation Management (Public Works Department)	\$55,000				
Total Estimated Expenditures	\$130,660				

BUDGETED FUNDING					
Weed Abatement	\$75,660				
Vegetation Management	\$55,000				
Total Estimated Funding Sources	\$130,660				

Projected Net Service Surplus / (Shortfall)	\$0

## **ALTERNATIVES:**

Council may direct staff to re-release the RFP; however, staff believes the lowest responsive proposal selected is within industry performance and cost.

## **ATTACHMENT:**

None



## Atascadero City Council

### Director's Report - Community Development Department

### General Plan Update Project "The Emerging Plan" (GPA21-0067)

### **RECOMMENDATION:**

Council and community receive an update on the General Plan Update project, provide direction to staff on key policy questions including the draft General Plan Map, and provide staff feedback on next steps.

### **DISCUSSION:**

A City's General Plan is the primary document that lays out the vision and policies for how a city will develop and function in the future. It is a best practice to update the document every decade or so. The City began a four-phased General Plan Update process in July 2021. Since then, the first two phases have been completed, phase three is wrapping up, and City staff is beginning phase four. At the City Council's previous hearing in August 2023, the City was at the beginning of phase three "exploring alternatives". Since then, staff has held a series of outreach events to help define the proposed land use alternative. Now, the draft plan is ready for City Council review, critique, and endorsement of the proposed "Preferred Alternative" (2045 General Plan Map) and the general policy direction associated with that alternative. This will allow us to continue developing the General Plan Document and Draft Environmental Impact Report, and proceed with additional outreach on the work that has been completed.

As a reminder, the following is an overview of General Plan Update Phases:

- <u>Phase 1: Scoping</u>: included project process refinements and development of a community outreach strategy.
- <u>Phase 2: Discovery</u>: included development of the Existing Conditions Report, Vision and Guiding Principles, and a range of community engagement meetings and activities to hear early feedback on the City's assets, challenges, and opportunities.
- <u>Phase 3: Exploring Alternatives</u>: included the development of growth and policy alternatives for Atascadero's future. This phase includes the selection of a draft land use map, projected population and growth estimates, and general policy direction (wrapping up).
- <u>Phase 4: A Plan for Atascadero 2045</u>: Involves development of the draft General Plan document and Draft Environmental Impact Report (now in progress).
- <u>Phase 5: Celebrating our Future</u>: Final outreach on the draft plan, creation of the final General Plan document and final Environmental Impact Report.

### **Analysis:**

At the August 2023 hearing, City Council provided general direction on individual land use change requests, draft population projections, land use "*Placetypes*", and specific focus areas upon which to focus potential land use changes. This feedback was used to create draft land use alternatives, which were used as a basis for public outreach. Public outreach comments were disseminated to assemble the draft land use plan. The draft land use plan is the culmination of City Council, Planning Commission, Staff Technical Advisory Committee (STAC), and community feedback.

### Summary of Key Community Feedback

The community workshops and Staff advisory team resulted in a substantial amount of feedback that helped develop the emerging plan. Some of these key points will be illustrated in the presentation. In summary, the public felt that significant attention should be given to transition zones between different land uses, such as multifamily and single-family, and commercial and residential. The public also felt strongly about establishing clear open space boundaries near creeks and the Salinas River. Community members expressed the desire to maintain rural Atascadero and our small-town charm.

The proposed draft plan identifies how the City may grow through changes to land use districts with a focus on options for future housing and employment locations within the areas that have access to adequate infrastructure. This evening staff will review these focus areas and illustrate the recommended changes to the General Plan Map. Discussion includes highlighting key policy areas, such as population and employment growth, economic development and fiscal health strategies, and anticipated infrastructure needs.

### **Key Policy Discussion Items**

### A. General Plan Population and Employment Growth Projections

- The City's current (2022) population is **29,857** and the forecasted population for the planning period (through 2045) is **37,937**. (The current General Plan projected our population would grow to 36,000 by 2025)
- The City's current total employment (2022) is **8,805** jobs. This results in a jobs/housing balance ratio of 0.84.
- Anticipated employment in 2045 is **14,142**. This will result in a change to the jobs/housing ratio to 0.**91** (up from the current **0.72**)

### **Forecasted Growth Summary**

	Existing (2022)	GP Horizon (2045)	Net Change (2022-2045)
Dwelling Units	12,287	15,612	+3,325
Population <sup>2</sup>	29,857	37,937	+8,080
Jobs	8,805	14,142	+5,337

### Jobs/Housing Ratio

Existing (2022)	General Plan Horizon (2045)
0.72	0.91

### **Dwelling Units**

2022 vs. 2045

J	ob	S
2022	VS.	2045

Residential (Dwelling Units)	Existing <sup>1</sup> (2022)		
Single-family	9,231		
Multifamily	3,056		
Total	12,287		

Residential (Dwelling Units)	General Plan Horizon (2045)
Rural Residential	5,264
Very Low Density Residential	1,513
Low Density Residential	1,932
Medium Density Residential	2,230
High Density Residential	2,183
Mixed Use	1,923
Downtown Mixed Use	567
Total	15,612

Non-Residential (Jobs)	Existing <sup>1</sup> (2022)			
Commercial	5,438			
Industrial	419			
Civic/Institutional	2,936			
Other	8			
Total	8,805			

Non-Residential (Jobs)	General Plan Horizon (2045)
Mixed Use	2,340
Downtown Mixed Use	3,201
Commercial	3,765
Innovation/Flex	2,018
Industrial	193
Community Recreation	79
Public/Quasi-Public	2,546
Total	14,142

These assumptions are based on land capacity, ability to expand infrastructure, and the anticipated growth rates for both residential and commercial sectors based on multiple factors. Historically, Atascadero has grown at an average rate of 1 to 2% per year with much larger population gains in the 1970s and again in the early 2000s. As these population numbers are used to make assumptions about anticipated infrastructure and service needs, the population growth expressed above provides a growth rate of roughly 1.3% over the planning period, allowing for conservative infrastructure and service needs modeling while remaining realistic about anticipated growth based on historic and current trends.

While there is not an optimal jobs/housing balance ratio to strive for, the City's current (and long-standing) jobs to housing imbalance indicates the potential to support opportunities for nonresidential, employment-generating uses in the City, which, on a perservice population basis, could simultaneously lead to higher net positive annual General Fund revenues. The proposed placetypes and changes with the focus areas are designed to help stimulate redevelopment and encourage jobs-centric businesses.

The employment numbers estimated above use regional growth modeling completed by SLOCOG in 2017 and adjusted for 2022 known numbers. The project team further refined these estimates to respond to the City Council's economic development goal focused on creating more higher wage jobs and attracting new industries to parcels/areas in

Atascadero that have access to infrastructure. The draft growth scenario for the emerging plan assumes a high employment growth scenario and an aggressive approach to attracting new business. Anticipating a slightly higher commercial growth rate will not only assist in the focus for jobs and business attraction but can help to ensure that infrastructure is planned to support these uses into the future with reduced barriers to development.

### **Action for City Council**

1. Endorse or suggest refinements to the population and employment growth projections to inform finalization of the emerging plan and proceed with detailed policy development and additional community outreach.

### B. Updated Land Use Designations (Placetypes)

The new land use plan includes new "placetypes." These placetypes are similar to land use designations but also include detail on the character of the various types of uses, such as the scale, design quality, and relationship to the street. Placetypes create more clarity around the character of new development and help us refine the land use map. It is important to remember that these placetypes will be further refined by zoning districts which provide more granular distinction of use areas within each placetype. The attachment includes images and general locations of each of the placetypes (Attachment 1).

A summary of the new land use categories/placetypes follows (refer to attached maps for specific locations of each district):

### Rural Residential (0.1-0.4 du/ac)

This designation replaces the three existing rural residential designations and combines them into one. This designation covers most of the west side and some east Atascadero residential sites that are not eligible for services such as wastewater. Lot size minimums would remain as they are today from 2 to 10 acres.

### **Very Low Density Residential (1-4 units per acre)**

This new designation is suited for areas that are within the urban services boundary and have access to sewer and adequate road access for emergency services. It would allow for single family properties to be ¼ to one acre in size based on available services and infrastructure. This would replace the City's existing RSF zones, (X, Y, and Z), which currently have ½ to one acre lot sizes and allowances for 4 units per acre with a PD overlay zone. This district would apply to areas near Atascadero Avenue south of Hwy 41 and some of the neighborhoods east of Hwy 101 and El Camino. Some areas within this district may not currently have access to sewer and would remain as larger parcels through a more specific zoning district within this placetype.

### Low Density Residential (5-12 units per acre)

This new designation would be similar in density to our current medium density multi-family designation which currently allows up to 10 units per acre but would be designed to support small lot single family developments, courtyard apartments, duplexes and triplexes, and townhomes in areas closer to services, El Camino

Real, and Hwy 101. This would serve as a transition zone between single-family neighborhoods and higher-density mixed use areas. Smaller lots of any size or shape would be allowed subject to objective development standards.

### Medium Density Residential (13-24 units per acre)

This new designation would be similar to our existing high-density multifamily designation and serves as a transition between low- and high-density multifamily areas. Development within these neighborhoods is envisioned to include attached townhome style development, and medium scale apartments. Smaller lots of any size or shape would be allowed subject to objective development standards.

### High Density Residential (25-36 units per acre)

This new designation would be the highest density multifamily zone designed to accommodate multi-story, multifamily development such as apartments. Dense smaller lots of any size or shape would be allowed subject to objective design standards, otherwise the standard minimum lot size would be one half acre.

### Mixed Use (20-36 units per acre)

The City's current General Plan has a mixed-use designation; however, it was not put into action on the City's adopted zoning map and specific development standards were never created. Instead, mixed use is allowed within the existing General Commercial designation when all residential units are above the ground floor. This new designation would strategically allow both residential and commercial uses and would allow some ground floor residential subject to objective standards in certain pre-determined zoning districts. Standards for vertical mixed-use and horizontal mixed-use could be developed and differentiated by zoning district. Areas along Morro Road and some locations outside of the prime commercial districts would be suitable for a mixed-use designation.

### Downtown Mixed Use (20-45 du/ac)

The downtown already allows for mixed use. This designation would increase the allowed residential density, while continuing to limit residential uses to the second floor or above. Specific density standards are yet to be developed and would be based on unit size, location, and other objective standards. Current residential density downtown is 24 units per acre.

#### Commercial

This designation is similar to the General Commercial designation on the current general plan map. It can accommodate large retail, service commercial uses, and smaller neighborhood commercial areas. It can be further refined through zoning to allow for differentiation between commercial areas.

### **Community Recreation**

This new designation is designed to accommodate privately owned sites that support indoor and outdoor recreational uses such as ball courts, go kart tracks, putting ranges, small sports fields, mini golf, and related uses that support private enterprise, as well as community focused uses such as churches and childcare centers.

#### Innovation/Flex

This new designation refines the existing Commercial Park Zone and responds to the future by setting up areas that can support head of household jobs and prioritize economic development supporting land uses while reducing outdoor storage and underutilization. This designation is envisioned to encourage flexible spaces that increase economic viability and foster synergy with a mix of business and pedestrian uses. The primary area for this designation fronts Hwy 101 at El Camino Real and along Ramona Road.

#### Industrial

Similar to the existing Industrial zones now in place along Traffic Way and Sycamore, this district would reflect the highest intensity land uses that accommodate manufacturing and industrial land uses with an emphasis on indoor and some outdoor land uses. Refined zoning standards will outline land uses and property development standards and will be used to filter uses appropriate to Atascadero's character and land use needs.

### Conservation/Parks/Open Space

Similar to current designations, this would accommodate both formal parks, and natural trail areas such as Pine Mountain and Three Bridges. Zoning would implement specific mapped areas and allowed uses of each, allowing differentiation between more active and passive use areas.

### **Public/Quasi Public**

Somewhat refined from today's public district, this designation would solely be for publicly owned and utilized land such as a fire station, police station, City Hall, schools, and related utility infrastructure such as water and wastewater treatment facilities.

### **Actions for City Council**

 Provide direction to staff and the consultant team on the proposed land use designations (placetypes). See attachments for general locations and image examples.

### **C.** Applicant Requested Amendments

City staff received 22 written requests to amend the General Plan designations of private properties prior to the last City Council meeting where focus areas and amendment requests were discussed. Following additional outreach, two more requests were submitted bringing to the total to 24. During the August 2023 City Council meeting, staff was directed to incorporate individual requests where neighborhood transitions were maintained and where sewer and essential infrastructure was present. The proposed map includes some of the requests where the requested change aligns with community goals and can be accommodated with existing or planned infrastructure.

The following provides a summary of received requests and whether such requests were accommodated within the emerging plan. The last column provides the proposed redesignation with brief notes. Some requests were incorporated as requested, some cannot be incorporated due to infrastructure deficiencies, and some are proposed to be incorporated as different designations than were requested by owners.

request	Incor	porated on draft map	Incorporated on draft map, but different than property owner request	Not incorporated on draft map
---------	-------	----------------------	--	-------------------------------

	Address	Applicant	Current map	Request	Sewer?	Focus Area?	In Emerging plan?
1	3105 El Camino Real	Knoph	Residential Suburban	RMF or Mixed-Use	Yes	3	<b>Yes</b> – Medium Density Residential
2	5655 Capistrano Ave	Knoph	Medium Density Multi- Family	High- Density Multi- Family	Yes	6	Changed to low density multi-family
3	2425 El Camino Real	Cal Coastal	Residential Suburban	High Density Multi- Family	Possible with Extension	3	Changed to low density multi-family
4	11450 Viejo Camino 11505 El Camino Real	Newton	Public	High Density Multi- Family	Yes	10	changed to Community Recreation
5	2400 Ramona Rd	Cagnina / Finnocchiaro	Public	Commercial	Possible with Extension	1	Yes – Changed to Commercial/Flex
6	10080 Atascadero Ave	Cleveland	Residential Suburban	½ acre lot Single- Family	Yes	No	Yes – Changed to very low density ½ acre
7	5205 Carrizo	Hawkins	Residential Suburban	½ acre lot Single- Family	Possible with Extension	No	<b>No</b> – no sewer available
8	5255 Carrizo	Hawkins	Residential Suburban	½ acre lot Single- Family	Possible with Extension	No	<b>No</b> – no sewer available
9	3995 Monterey Rd @ San Anselmo	Hawkins	1.5-2.5 acre Single- Family	Commercial	Yes	4	No – environmental constraints

10	8559 Santa Rosa	Armet	1 acre Single- Family	½ acre lot Single- Family	Yes	No	Yes-Redesignated very low density single-family
11	8496 Santa Rosa	Villa	1 acre Single- Family	Increased density	Yes	No	Yes-Redesignated very low density single-family
12	8011-8045 Curbaril	Zappas	Commercial	High density Multi- Family	Yes	7	Designated Mixed- Use –ground floor residential to be determined by future zoning
13	7900 Portola	Jenne	Commercial	Residential	Yes	7	Designated Mixed- Use – development ground floor residential to be determined by future zoning
14	3200 Silla Rd	Trupe	Residential Suburban	Increased residential density	Possible with Extension	3	Yes - Designated medium density residential
15	9900 Santa Lucia	Stark / Armstrong	Residential Suburban	1.5-2.5 acre Single- Family	No	No	<b>No</b> – no sewer available
16	5705 Olmeda	Family Care Network	Medium Density Multi- Family	High Density Multi- Family	Yes	- 6	Yes – Designated medium density residential (24 units/acre)
17	9040-9050 Ramage Dr	Gouff / Sedley	1.5-2.5 acre Single- Family	½ or 1 acre lot Single-Family	No	No	<b>No</b> – no sewer available
18	2555 El Camino Real	Laughlin	Residential Suburban	High Density Multi- Family	Possible with Extension (anticipated with Del Rio Specific Plan)	3	Yes – changed to medium density multi-family (24 units/acre)
19	7775 and 7725 Gabarda Rd	Shannon	Residential Suburban	Higher density	No	No	<b>No</b> – no sewer available
20	2450 / 2470 El Camino Real	Morrison	Commercial Park	Allowance for Mixed- Use	Yes	2a	Yes – changed to mixed-use designation

21	7275 Portola	Athey	Single- family (1.5 - 2.5 acres)	½ or 1 acre lot Single-Family	No	No	<b>No</b> – no sewer available
22	11750 Viejo Camino		Public	High Density Multi- Family	Yes	10	Changed to community recreation
23	11920 Viejo Camino	Dove Creek Church	Public	Multi- Family	Yes	10	Changed to medium density multi-family (24 units/acre)
24	8005 San Gabriel Rd	Smith – Hope ELCA	Residential Suburban	Multi- Family	Yes	No	No – surrounded by rural area – SB4 potential path forward

### **General Plan Update Alternative**

The Preferred Alternative or "Emerging Land Use Plan" includes a combination of new and refined land uses and updated land use designations ("Placetypes"). The next step will involve developing refined general plan descriptions, a refined circulation plan, and policies to accompany the map and provide the community with a roadmap for the vision of Atascadero into the future. Following Council direction, the consultant team and staff will prepare the draft 2045 General Plan document (under Phase 4: A Plan for Atascadero 2045), which will then become the basis of an additional significant outreach opportunity during phases four and five (Final Plan and Environmental Review).

### Anticipated process milestones for Phase 4 and 5 include:

### 1. EIR Notice of Preparation (Spring 2024)

Once the draft map has been finalized, the City can begin work on the Environmental Impact Report. This will include refining the project description and holding a scoping meeting to outline the scope of the EIR.

### 2. Draft General Plan (Summer - Fall 2024)

With the draft map complete, staff and the consultant will refine existing and draft new policies for inclusion in the document.

### 3. Draft Environmental Impact Report (Summer – Fall 2024)

The early stages of the EIR will begin once Council has selected the emerging plan.

### 4. Community Engagement Series #3 (Fall 2024)

With the draft document in hand, and the draft map solidified, additional outreach, study sessions, a Staff Technical Advisory Committee Meeting, and other discussions will be crucial to finalize the draft plan.

### 5. The Grand Finale

The culmination of the update will be City Council adoption of the new General Plan and certification of the EIR. We hope to be at the finish line by the end of 2024. Following EIR certification and plan adoption, we will need to move immediately into preparing a new zoning ordinance and zoning map that corresponds to the new General Plan (2025).

### **Conclusion:**

Staff is seeking input and direction from the Council on the key policy questions (Council Action Items) outlined in this report and summarized as follows:

- 1. Provide input on draft population and employment growth projections.
- 2. Endorse draft land use emerging preferred land use alternative map.

Feedback on these items will be used to further refine the policy options and alternatives currently being developed. Ultimately, the Preferred Alternative will form the basis of the new General Plan.

### **ALTERNATIVES:**

Council may direct staff to modify draft materials or include additional analysis in the General Plan Alternatives process. Council should keep in mind that substantial changes to the process at this juncture may impact the budget and timeframe of the project.

### **ATTACHMENTS:**

1. Presentation including placetypes and focus areas.

AGPU Existing Conditions Reports available online at: www.atascadero2045.org/documents

## "BIG MOVES"

The Big Moves represent key **land use objectives and strategies** that will help advance the Council's True North Statements, General Plan Vision and Guiding Principles, and community desires . . .



CREATE A MIX OF HOUSING TYPES



ATTRACT NEW INDUSTRIES AND HIGHER WAGE JOBS



IMPROVE MOBILITY, ACCESS, AND SAFETY



ADDRESS PUBLIC INFRASTRUCTURE NEEDS



ENSURE FISCAL SUSTAINAIBLITY

### "BIG MOVES"



# CREATE A MIX OF HOUSING TYPES

Support current and future community needs and choices by expanding the types, formats, and affordabilities of new housing in Atascadero.

- 1. Allow higher-density residential and mixed-use projects within downtown and along key parts of El Camino Real that are accessible to a range of community services, amenities, and activities.
- 2. Consider development incentives for projects that provide needed workforce housing near areas of employment.
- 3. Encourage incremental infill housing in traditionally single-family areas that is in character with the neighborhood scale (second units, duplexes).

## "BIG MOVES"



# ATTRACT NEW INDUSTRIES AND HIGHER WAGE JOBS

Cultivate a successful, resilient, and diverse business environment that supports existing and new businesses, attracts innovative and emerging industries, and increases higher wage jobs in Atascadero.

- Encourage business investment within key Focus Areas through targeted regulatory and financial incentives (onsite parking reductions, infrastructure upgrades).
- 2. Actively market Atascadero as a businessfriendly city, and engage technology, research and development, and similar industries to locate in the city.
- 3. Provide opportunities for flexible building uses and conversion of spaces within key commercial and mixed-use Focus Areas.

## "BIG MOVES"



# IMPROVE MOBILITY, ACCESS, AND SAFETY

Create and maintain a citywide circulation network that provides safe, efficient, and convenient mobility choices for all people in Atascadero.

- Enhance multi-modal street design and amenities along El Camino Real and Morro Road within housing and employment Focus Areas to encourage and accommodate more walking and biking.
- 2. Create a network of emergency routes for wildfire-prone areas that provide both safe evacuation for residents and efficient entry for first responders.

## "BIG MOVES"



# ADDRESS PUBLIC INFRASTRUCTURE NEEDS

Maintain adequate and efficient backbone infrastructure to support current and future community, business, and development needs in Atascadero.

- 1. Expand telecommunications infrastructure and public utilities to and within key employment Focus Areas.
- 2. Implement streetscape improvements along El Camino Real and Morro Road near major planned residential and employment nodes to incentivize new development.

## "BIG MOVES"



# **ENSURE FISCAL SUSTAINABILITY**

Balance new public investment and private development to maintain sustainable and resilient fiscal resources for the City of Atascadero.

- 1. Prioritize public investments that have a positive influence on long-term economic growth, including focusing infrastructure improvements within employment-generating Focus Areas.
- 2. Use financing mechanisms that provide for new development contributes to both near-term investment and long-term infrastructure maintenance.
- 3. Acknowledge the fiscal implications of different land use types and the necessity of maintaining a balanced land use mix to mitigate fiscal vulnerabilities during variable market cycles.

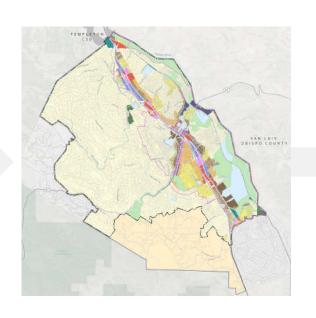
# **III. Emerging Preferred Alternative**

## **EMERGING PREFERRED ALTERNATIVE | Overview**

## **Placetypes**



## **Citywide Diagram**



## **Focus Areas**



## **PLACETYPES**

The new Placetypes are similar to land use designations but also include **details regarding the character** of the various types of uses, such as scale, design quality, and relationship to the street.









## **PLACETYPES**

### **RURAL RESIDENTIAL**

0.1 - 0.4 du/ac

One home on a lot one acre or larger in size, depending on slope conditions







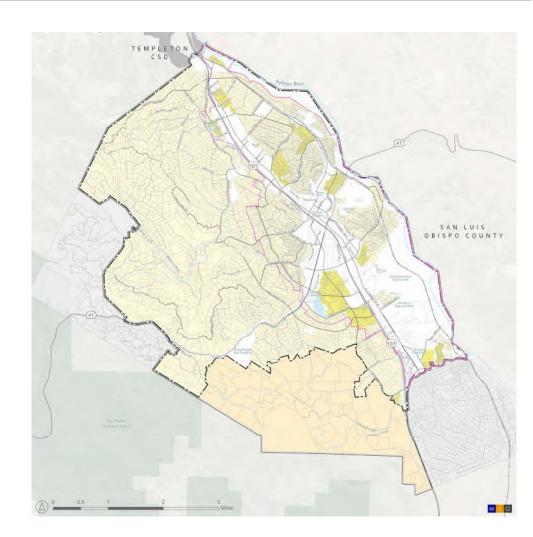
### **VERY LOW DENSITY RESIDENTIAL**

1 - 4 du/ac

One home on a lot generally less than one acre in size









## **PLACETYPES**


#### LOW DENSITY RESIDENTIAL

### 5 - 12 du/ac

Detached and attached single-unit homes, duplexes, triplexes, fourplexes, and cottage courts










### **MEDIUM DENSITY RESIDENTIAL**

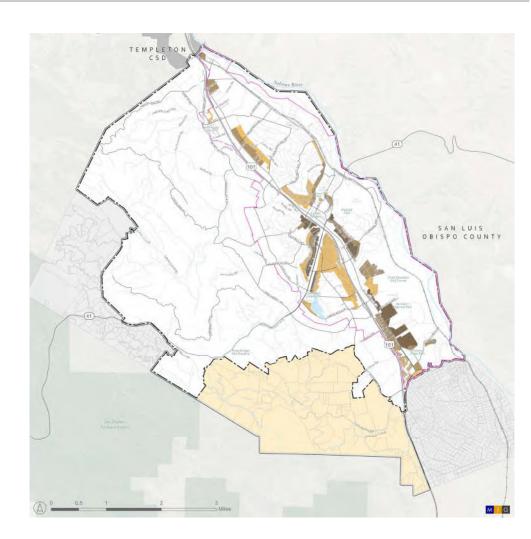
### 13 - 24 du/ac

Cottage clusters, duplexes, triplexes, fourplexes, and townhomes












## **PLACETYPES**

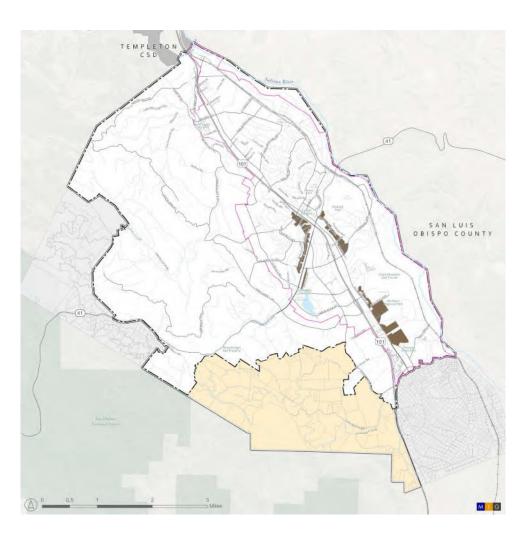
# HIGH DENSITY RESIDENTIAL 25 - 36 du/ac

Apartments and condominiums











## **PLACETYPES**

### **Mixed USE**

### 20 - 36 du/ac | 1.0 FAR max

Combined commercial and residential uses within a project site









# DOWNTOWN MIXED USE 20 - 45 du/ac | 3.0 FAR max

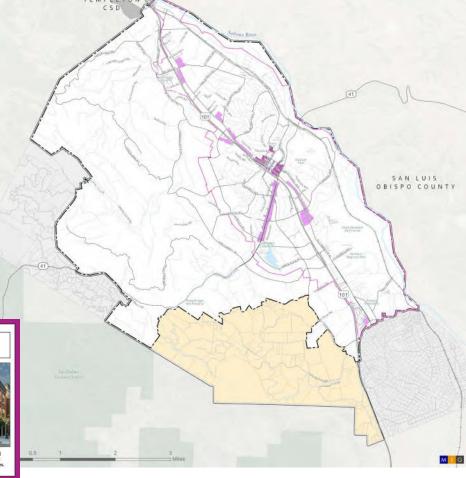
Mix of civic, dining, shopping, recreation, residential, and other pedestrian oriented uses












## **PLACETYPES**

# COMMERCIAL 0.6 FAR max

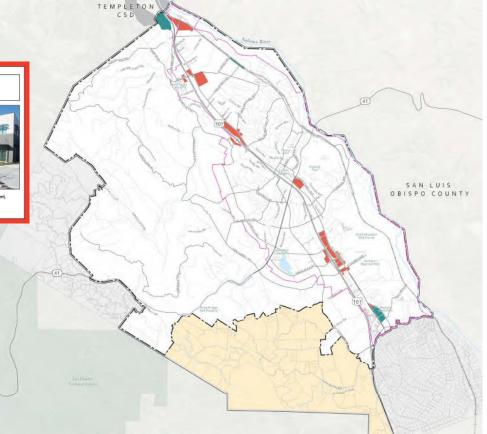
Retail stores, offices, restaurants, entertainment, service uses














## COMMUNITY RECREATION 0.3 FAR max

Privately developed and managed recreation and communityserving uses







## **PLACETYPES**

## INNOVATION/FLEX 0.6 FAR max

R&D, light manufacturing, creative industries, and dining










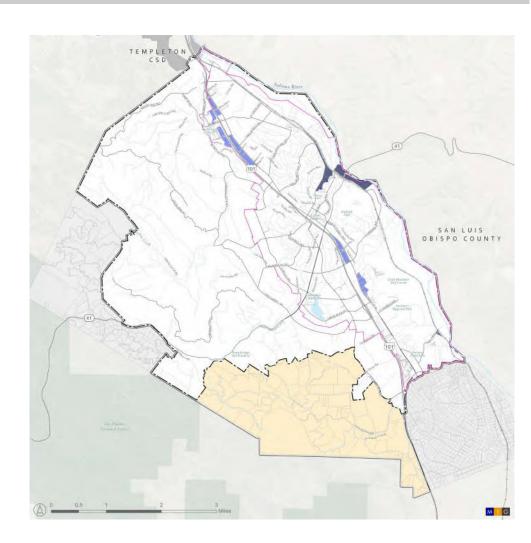
## INDUSTRIAL 0.8 FAR max

Manufacturing, materials processing, assembly, and equipment and more intensive service uses than other commercial areas










## **PLACETYPES**

### **CONSERVATION/PARKS/OPEN SPACE**

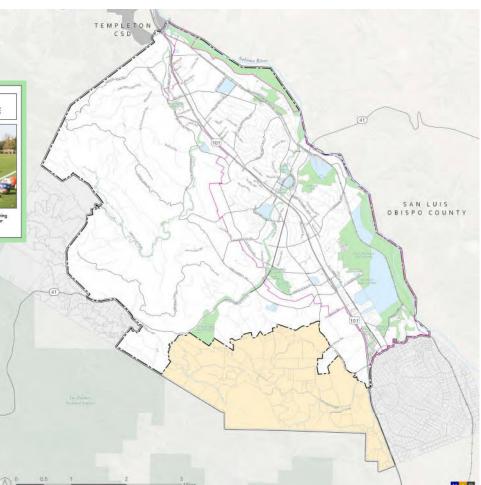
Parks and recreation and community-serving uses, habitat preserves, rivers and creeks, other protected lands













# PUBLIC/QUASI PUBLIC 0.8 FAR max

Government facilities, public schools, and private utilities







## 2045 CITYWIDE DIAGRAM | Methodology

### City Council Direction

- True North Statements
- 2045 General Plan Vision and Guiding Principles
- Placetypes and Focus Area discussions

# Community Ideas and Feedback

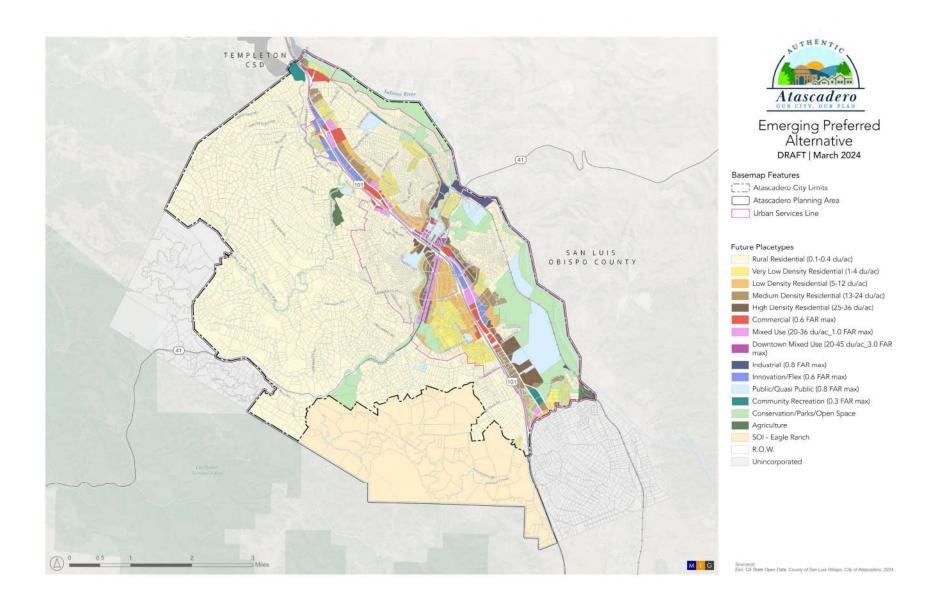
- Pop-Up Events
- Community Open House
- Online Survey
- Developer Focus Group Meetings
- High School Student Projects
- Property owner General Plan Amendment requests (22 applications)

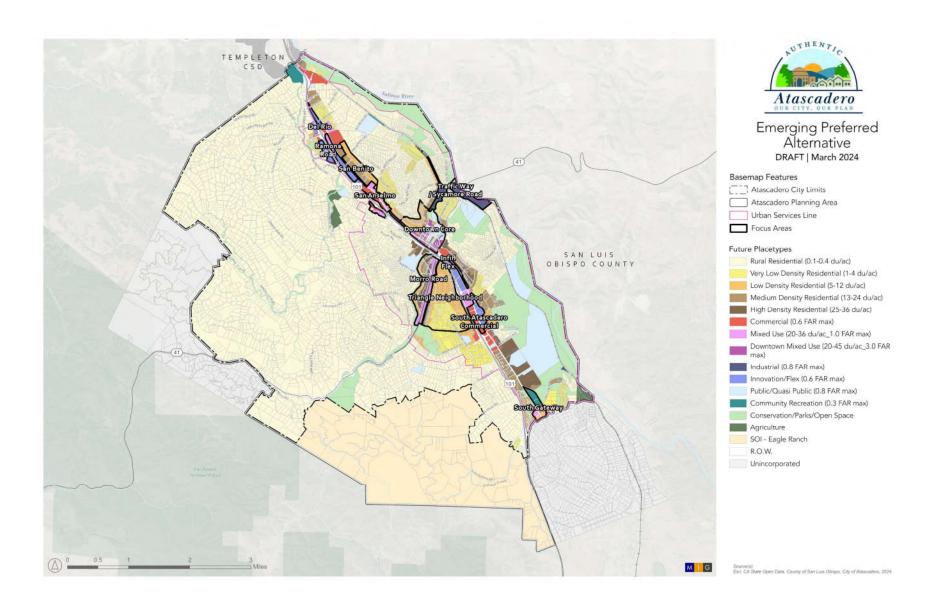
### Capacity Analysis

- Pending or known future projects
- Vacant and underutilized parcel analysis
- Physical constraints (topography, sensitive habitats, flooding, limited access, etc.)
- Infrastructure capacity and relative ease to expand or upgrade

# Growth Forecasting

- Evaluation of historic growth trends for Atascadero, SLO County, and the broader Central Coast region
- Analysis of realistic employment growth forecasts based on current and anticipated future market conditions
- Council priorities (higher wage jobs, future jobs/housing balance, etc.)





## **FOCUS AREAS**

The Focus Areas represent **primary opportunity areas** for new buildings, uses, activities, and investments based on Council, Commission, STAC, and community input.

Each Focus Area is envisioned to have a distinctive set of land uses, community amenities, and other features.





## **FOCUS AREAS**

The Focus Areas were identified based on several factors:

- Areas that support the growth and community design objectives outlined in the Vision Statement and Guiding Principles
- Areas currently designated for commercial, office, mixed use, or industrial uses
- Areas along major corridors and near Highway 101 that have good access to local and regional road networks, pedestrian and bicycle amenities, and civic destinations
- Areas that have infrastructure available to support new and more intensive commercial and residential development
- Areas that have the potential to become more walkable and economically viable as new and more intensive development occurs



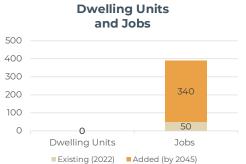


## A. Ramona Road Focus Area

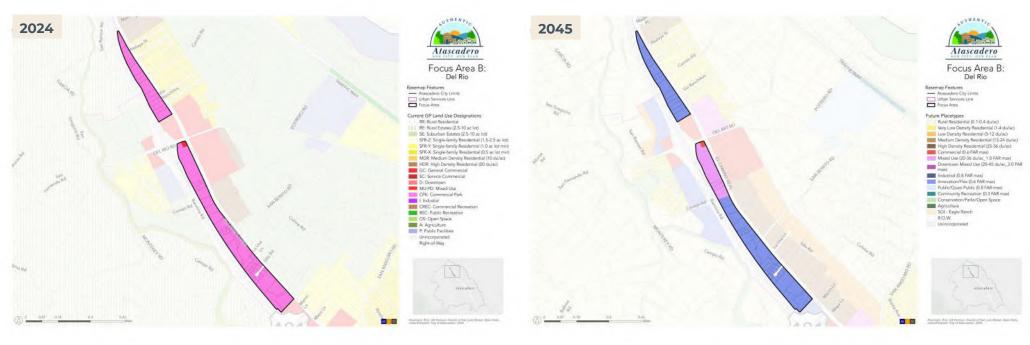


### **Key New Concepts and Changes**

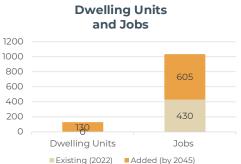
Create a light industrial and business park zone from the Public District that abuts Ramona Road and Highway 101 south of Del Rio Road.



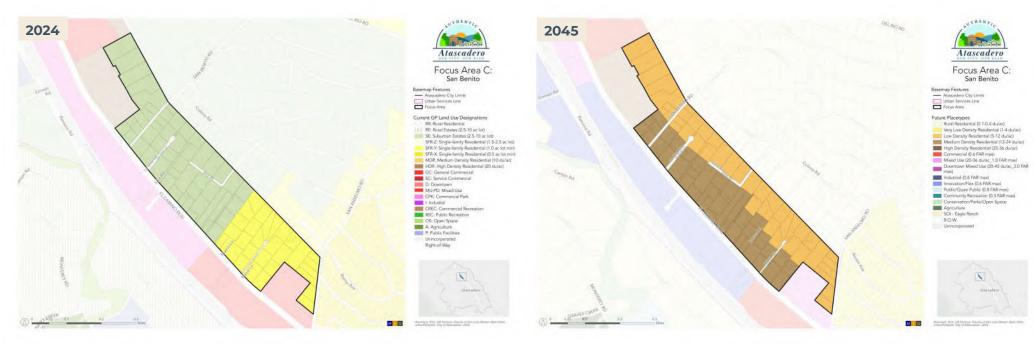
## **B. Del Rio Focus Area**



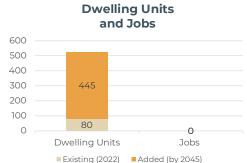
- Designate retail and tourist-serving uses at the Del Rio Road/El Camino Real intersection.
- Expand light industrial uses along El Camino Real on smaller parcels fronting Highway 101.



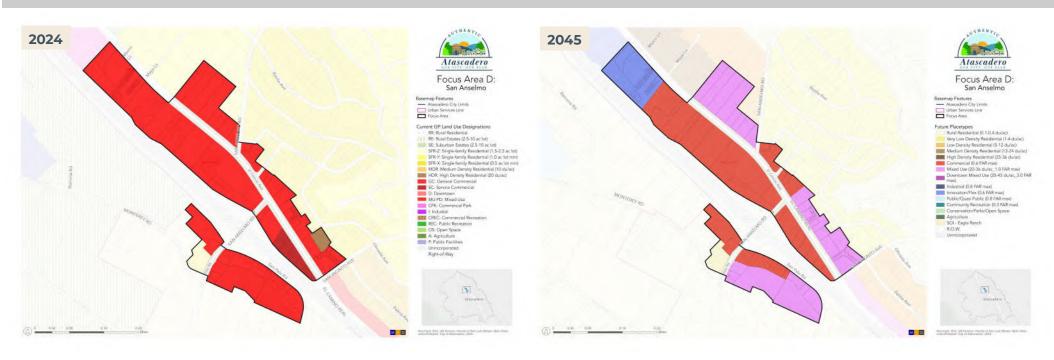
## C. San Benito Focus Area



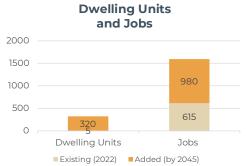
- Explore opportunities for higher density housing and cottage-court type development east of El Camino Real.
- Create a transition in density of development on large parcels moving back from El Camino Real.



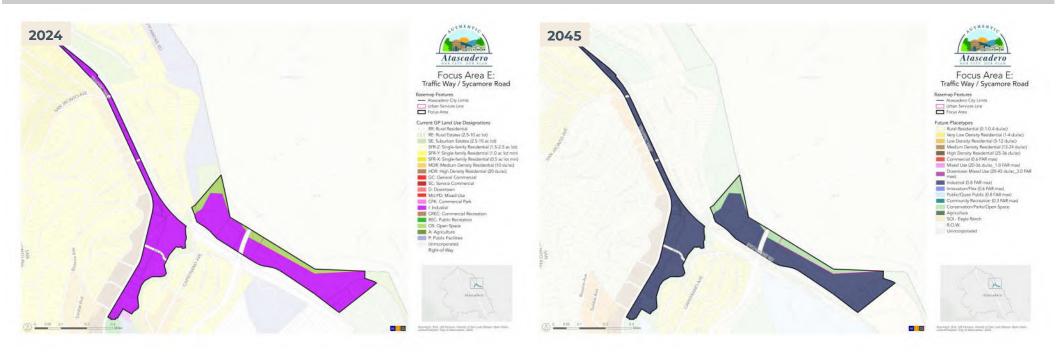
## D. San Anselmo Focus Area



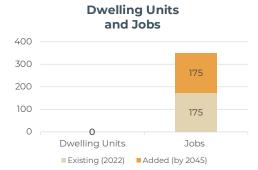
- Create a research & development area along El Camino Real on parcels fronting Highway 101.
- Allow additional higher density residential and mixed-use opportunities on the east side of El Camino Real.
- Refine land uses to focus on job growth and clarify circulation patterns on the west side of Highway 101.



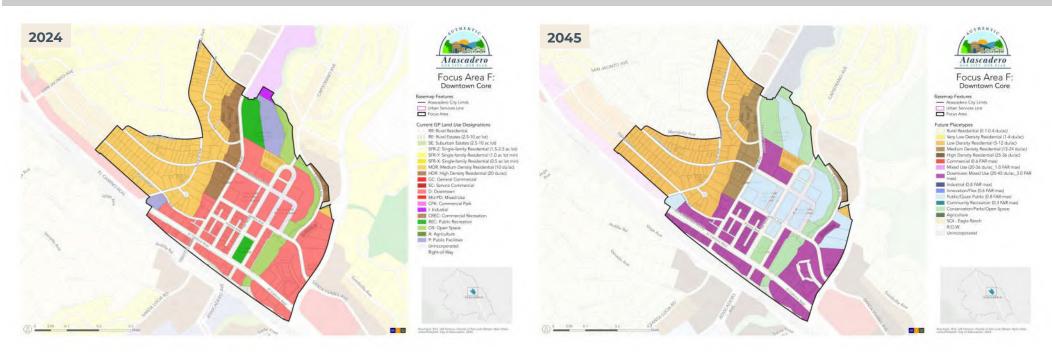
## E. Traffic Way / Sycamore Road Focus Area



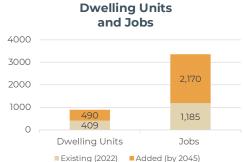
- > Transition away from heavy industrial and storage uses in favor of light industrial and research & development uses.
- Create a business park character where industrial zones consider adjacent residential areas (and create buffers/transitions).
- Consider expanding the light industrial area south along Sycamore Road.



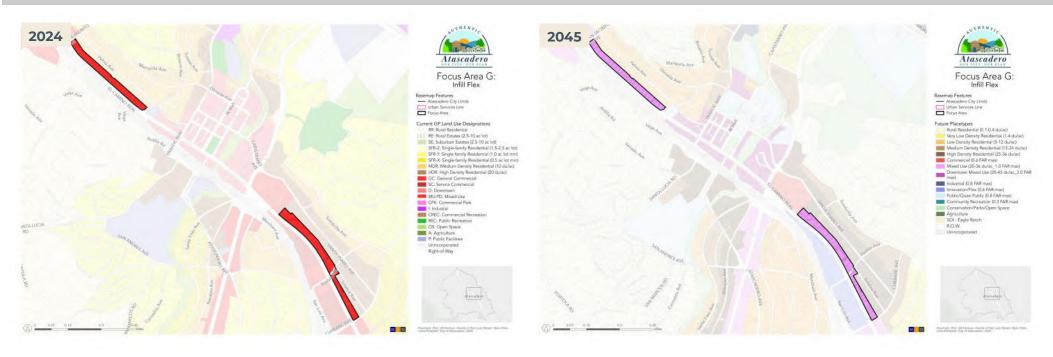
# F. Downtown Core Focus Area



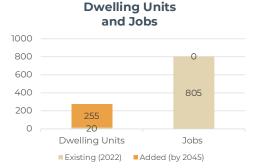
- Expand restaurants, community retail, and larger mixed-use projects to contribute vitality to the City's core.
- Incentivize non-retail businesses in Downtown to relocate to the Highway 41 corridor.
- Support infill multi-family and missing middle development in surrounding neighborhoods where sewer service is available.



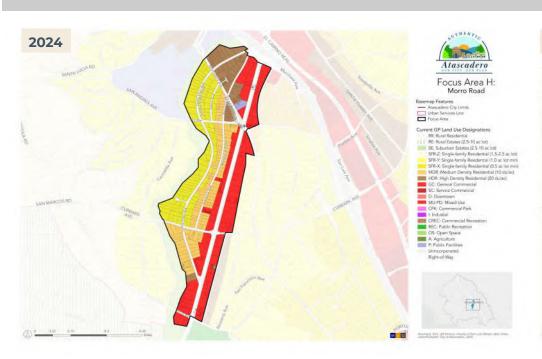
# **G. Infill Flex Focus Area**

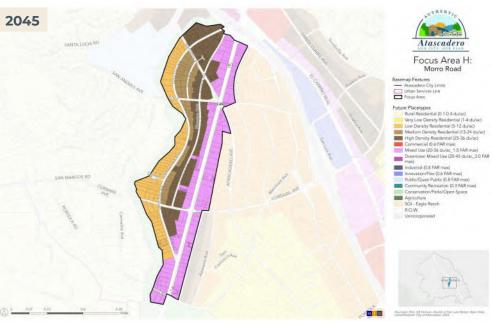


- Establish a flexible land use pattern on shallow lots on the east side of El Camino Real (between San Jacinto and Rosario and between the Vons center and Curbaril) that can accommodate both high density residential and commercial uses.
- Encourage infill residential development at mid-block locations along El Camino Real.
- Encourage focused commercial at major intersections and key nodes.

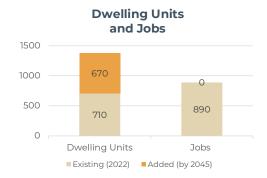


# H. Morro Road Focus Area

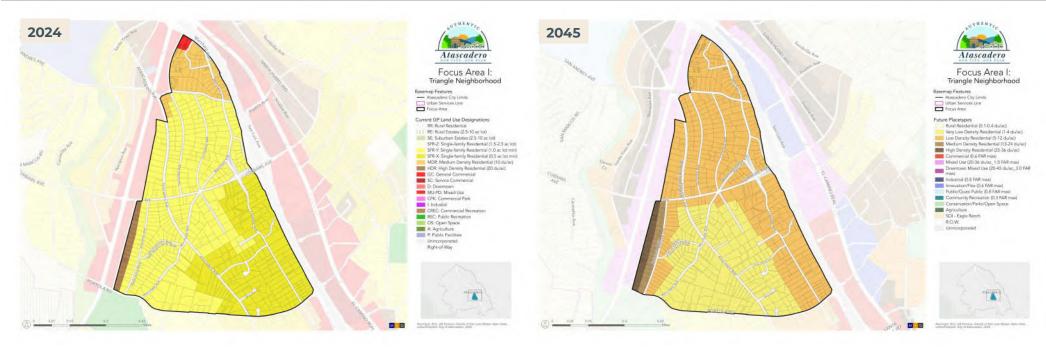




- Create a new professional office, retail, and employment area focused on (but not limited to) the medical industry, including research & development uses.
- Support higher density multi-family and missing middle infill housing in the neighborhood north of Highway 41 to Atascadero Creek.

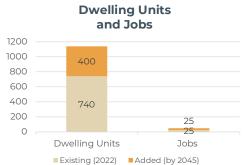


# I. Triangle Neighborhood Focus Area

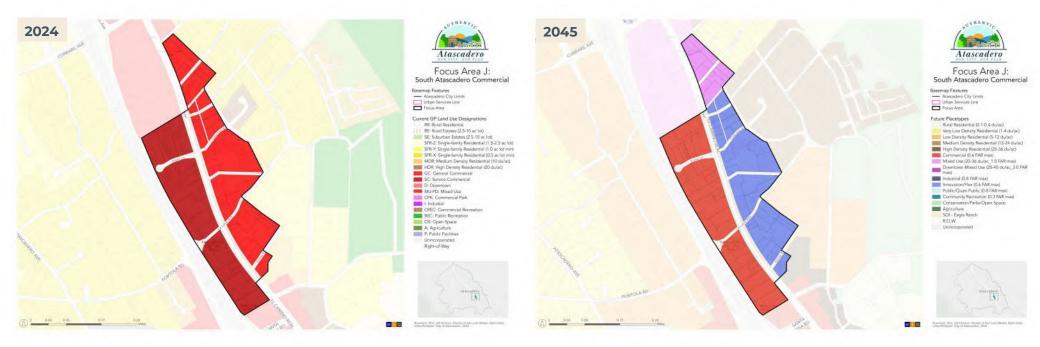


## **Key New Concepts and Changes**

Support multi-family infill housing, including missing middle and small-lot subdivisions in the neighborhood bordered by Highway 41, Portola Road, and Highway 101.

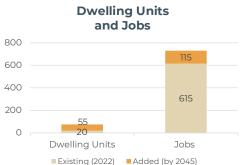


# J. South Atascadero Commercial Focus Area

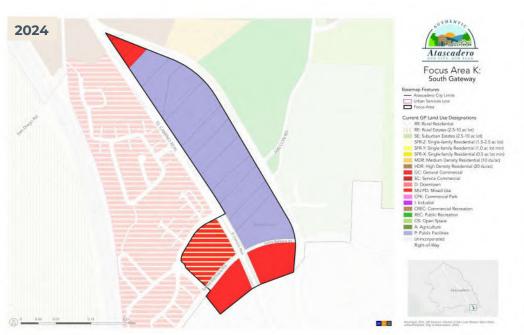


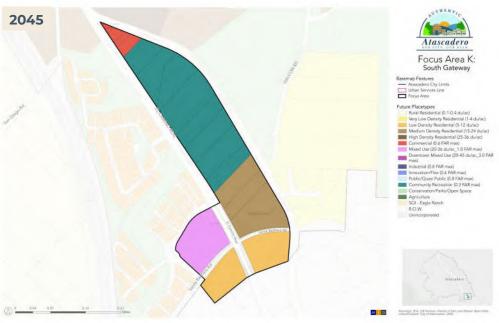
## **Key New Concepts and Changes**

Create a light industrial and business park zone south of the Curbaril Avenue and El Camino Real commercial node.

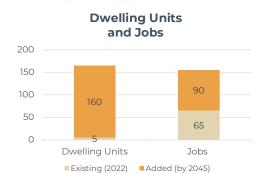


# K. South Gateway Focus Area





- Create a gateway area that includes multi-family and mixed-use, but likely at a lower scale due to infrastructure and flooding constraints.
- Consider clustering/density transfer to avoid floodprone areas. Look at the intersection of Santa Barbara Rd and El Camino Real to determine best gateway uses.



# **2045 GENERAL PLAN GROWTH FORECASTS**

### **Dwelling Units**

2022 vs. 2045

Residential (Dwelling Units)	Existing <sup>1</sup> (2022)
Single-family	9,231
Multifamily	3,056
Total	12,287

	<b>Residential</b> Dwelling Units)	General Plan Horizon (2045)
	Rural Residential	5,264
	Very Low Density Residential	1,513
	Low Density Residential	1,932
	Medium Density Residential	2,230
	High Density Residential	2,183
	Mixed Use	1,923
	Downtown Mixed Use	567
Т	otal	15,612

### Jobs

2022 vs. 2045

Non-Residential (Jobs)	<b>Existing<sup>1</sup></b> (2022)
Commercial	5,438
Industrial	419
Civic/Institutional	2,936
Other	8
Total	8,805

_	I <b>on-Residential</b> Iobs)	General Plan Horizon (2045)
	Mixed Use	2,340
	Downtown Mixed Use	3,201
	Commercial	3,765
	Innovation/Flex	2,018
	Industrial	193
	Community Recreation	79
	Public/Quasi-Public	2,546
Т	otal	14,142

### **Forecasted Growth Summary**

	Existing (2022)	GP Horizon (2045)	Net Change (2022-2045)
Dwelling Units	12,287	15,612	+3,325
Population <sup>2</sup>	29,857	37,937	+8,080
Jobs	8,805	14,142	+5,337

### **Jobs/Housing Ratio**

<b>Existing</b> (2022)	General Plan Horizon (2045)
0.72	0.91

#### Sources

City of Atascadero GIS (2023), SLO County Accessor (2022), Urban Footprint (2024), California DOF (2023), EPS (2024), and MIG (2024).

#### Notes

- Existing land use represents what is currently "on the ground" in 2022. It is based on a combination of County Accessor information, data from UrbanFootprint, and review of recent aerials.
- 2. Population estimates assume a 2.43 person per household ratio, based on demographic trends.



# Atascadero City Council

## Staff Report - Community Development Department

## General Plan & Housing Element Annual Progress Report 2023 (CPP 24-0020)

### **RECOMMENDATION:**

Council review and accept the Annual General Plan and Housing Element Progress Reports for 2023.

### **DISCUSSION:**

### <u>Background</u>

The State of California requires cities to file an Annual General Plan Progress Report to the Office of Planning and Research (OPR) and a Housing Element Annual Progress Report (APR) to the Department of Housing and Community Development (HCD). The purpose of this report is to monitor the City's implementation of the City's General Plan policies, particularly policy implementation that involves the production of housing. A copy of the Annual General Plan and Housing Element Progress reports are attached for reference.

### **Analysis**

The primary purpose of the annual progress report is to monitor the implementation of the City's General Plan Housing Element and progress toward meeting the City's Regional Housing Needs Allocation (RHNA). These regional housing allocations are required to be used by the City when updating the Housing Element. They are the basis for assuring that adequate sites are zoned and available to accommodate the minimum number of units allocated to Atascadero. These housing allocation numbers are not housing unit quotas that the City must achieve, but instead are housing targets that the City must plan for through targeted zoning, site identification, and reduction of obstacles to development. State Housing Element law requires that each City and County identify and analyze existing and projected housing needs within their jurisdictions, and prepare goals, policies, programs, and quantified objectives to further the development, improvement, and preservation of housing.

The San Luis Obispo Council of Governments (SLOCOG) provides each City in our County with a specific allocation of additional housing units that must be accommodated in each jurisdiction's land use plan. SLOCOG has completed the Regional Housing Needs Allocation (RHNA) and 843 total units have been allocated to the City of Atascadero for this RHNA cycle (2020-2028). Attachment 1 includes the relevant tables and data the City will be submitting to HCD. Note that the APR report format is catered to larger jurisdictions and Atascadero does not have relevant data, such as housing element rezoning or commercial density bonus implementation, to fill out the entirety of

the tables in the report; therefore, only relevant tabs are included in the attachment. The full submittal is available for review by contacting the Planning Department.

One substantial component for this RHNA cycle is that the City can include Accessory Dwelling Units (ADUs) in our RHNA allocation. However, the City does not require deed restrictions on ADUs to ensure long-term affordability. Instead, the City assumes the affordability is built in due to the design of an ADU and the fact that it shares a property with a primary residence. This is supported by the State's justification for the adoption and expansion of ADU laws as well as a countywide study completed in 2020 which shows the affordability of ADUs in the moderate to low range.

In 2023, the City issued permits to construct 115 new residential units. These include:

- 67 deed-restricted low-income units.
- 8 deed-restricted moderate-income units.
- 24 new ADUs with 12 qualifying as low-income units, and 12 as moderately affordable units.
- 9 units that qualify as affordable-by-design to moderate-income households based on size and product type.
- The remainder of the units (8) are considered above moderate, or "market rate" units.

ADUs are included in our RHNA based on a regional rent study completed by SLO County in 2020. The study allows local jurisdictions to count 50% of ADUs as low-income and the other 50% as moderate-income. 12 of the issued moderate-income units and 12 of the completed moderate-income units are accessory dwelling units allowed per the regional rental study. The remaining are considered affordable by design based on State laws passed related to housing affordability and infill development (SB 9 in particular).

	Ext/Very Low	Low	Mod	Mkt rate	TOTAL
2020		5	4	36	45
2021	3	13	54	66	136
2022		11	29	13	53
2023		79	28	8	115
RHNA	207	131	151	354	843
2019 -2020 credits		5	4	36	45
Remaining Balance	204	18	32	195	449

Based on the City's recently adopted Housing Element land inventory, there is sufficient land to continue to meet the 6th Cycle RHNA allocation, even with the recent development of identified sites that did not develop at the low-income target rate. Newly adopted State laws require that cities now monitor the development of all sites identified to meet RHNA goals and take proactive action to rezone properties as needed should those identified sites not develop at full density or provide the number of affordable units anticipated by the Housing Element.

### 2023 Permits in the Pipeline

There are several existing approved multifamily residential entitlements and permits that have been issued in 2023 that will add to the City's housing stock as these projects move forward. Notable projects include:

Project Name	Address	Housing Type	Number of Units (remaining Entitlement)	Number of Units (Construction or complete)	Number of affordable or accessible units
Grand Oaks Micro- Community	4711 EI Camino Real	Detached Single-Family / Live-work	4	10 complete, 16 under construction	3 deed- restricted, 27 affordable by design (moderate)
Emerald Court	2505 El Camino Real	Residential Multifamily	11	Construction expected to begin mid-2024	1 very low
Emerald Ridge	2605 EI Camino Real	Residential Multifamily	172	36 complete, phase 2 expected to begin in early 2025	0
Curbaril Mixed-Use	8045 Curbaril Avenue	Residential Multifamily	53 units		53 low
Del Rio Ridge/People's Self-Help Housing	2455 El Camino Real	Residential Multifamily	42 units		42 very low and low
Ten850	10850 El Camino Real	Attached single-family / multi-family		75 units (under construction)	15 (potential for more as affordable by design - moderate)
California Manor II	10165 EI Camino Real	Apartment		76 units (under construction)	75 deed- restricted (67- low, 8 - moderate), 1- moderate manager unit
La Moda Downtown Mixed-Use	5730 El Camino Real	Residential Multifamily	9		1 deed- restricted (1 – very low)

These projects are expected to result in approximately **442 units** that will be completed or under construction by the end of 2024 with additional entitlements remaining for Emerald Ridge into 2025.

### 2023 Planning Division Applications & Entitlements

The attached 2023 Annual General Plan Report highlights the residential and commercial applications and entitlements that were processed last year. Provided below are a few highlights that support the City's RHNA goals.

### The Planning Division Highlights

- 65 applications in process in 2023.
- Affordable Housing Development Impact Fee Deferral Ordinance.
- CEQA/Development Process Streamlining.
- Objective Design Standards/Small-lot Subdivision Standards.
- Paseo Paloma (People's Self-Help Housing) 72-unit affordable multifamily housing on Atascadero State Hospital Surplus Land (El Camino Real and Musselman Drive).

### **The Building Division Highlights**

- 72 new Junior ADU, ADU, single-family, and multifamily residential building permits were "finaled" or completed in 2023.
- Received and processed 2,205 building permit applications (up from 2,106 in 2022 and a record year).
- In 2023, City inspectors made 1,667 construction and safety-related inspections associated with building permit activity.
- The Building Division "finaled" or completed 1,303 building permits (up from 1,279 in 2022 and a record year).

### FISCAL IMPACT:

None.

### **ATTACHMENTS:**

- 1. 2023 HCD Annual Progress Report
- 2. 2023 Annual General Plan Progress Report

Jurisdiction	Atascadero	
Reporting Year	2023	(Jan. 1 - Dec. 31)
Housing Element Planning Period	6th Cycle	01/01/2021 - 12/31/2028

Building Permits Issued by Affordability Summary			
Income Level		Current Year	
	Deed Restricted	0	
Very Low	Non-Deed Restricted	0	
	Deed Restricted	67	
Low	Non-Deed Restricted	12	
	Deed Restricted	8	
Moderate	Non-Deed Restricted	20	
Above Moderate		8	
Total Units		115	

Note: Units serving extremely low-income households are included in the very low-income permitted units totals

Units by Structure Type	Entitled		Permitted	Completed
Single-family Attached		0	0	0
Single-family Detached		0	15	1
2 to 4 units per structure		0	0	0
5+ units per structure		76	76	0
Accessory Dwelling Unit		0	24	6
Mobile/Manufactured Home		0	0	0
Total		76	115	7

Infill Housing Developments and Infill Units Permitted	# of Projects	Units
Indicated as Infill	32	107
Not Indicated as Infill	8	8

Housing Applications Summary	
Total Housing Applications Submitted:	12
Number of Proposed Units in All Applications Received:	168
Total Housing Units Approved:	93
Total Housing Units Disapproved:	0

Use of SB 35 Streamlining Provisions - Applications	
Number of SB 35 Streamlining Applications	0
Number of SB 35 Streamlining Applications Approved	0

Units Constructed - SB 35 Streamlining Pern	nits		
Income	Rental	Ownership	Total
Very Low	0	0	0
Low	0	0	0
Moderate	0	0	0
Above Moderate	0	0	0
Total	0	0	0

Streamlining Provisions Used - Permitted Units	# of Projects	Units
SB 9 (2021) - Duplex in SF Zone	0	0
SB 9 (2021) - Residential Lot Split	0	0
AB 2011 (2022)	0	0
SB 6 (2022)	0	0
SB 35 (2017)	0	0

Ministerial and Discretionary Applications	# of Applications	Units
Ministerial	5	89
Discretionary	7	79

Density Bonus Applications and Units Permitted	
Number of Applications Submitted Requesting a Density Bonus	2
Number of Units in Applications Submitted Requesting a Density Bonus	81
Number of Projects Permitted with a Density Bonus	0
Number of Units in Projects Permitted with a Density Bonus	0

Housing Element Programs Implemented and Sites Rezoned	Count
Programs Implemented	40
Sites Rezoned to Accommodate the RHNA	0

 Jurisdiction
 Atascadero

 Reporting Year
 2023
 (Jan. 1 - Dec. 31)

 Planning Period
 6th Cycle
 01/01/2021 - 12/31/2028

# ANNUAL ELEMENT PROGRESS REPORT Housing Element Implementation

Note: "+" indicates an optional field
Cells in grey contain auto-calculation formulas

### Table A

Housing Development Applica	tions Submitted
-----------------------------	-----------------

	Project Identifier				Unit Types							Pi	roposed Uni						Total Approved Units by Project	Total Disapproved Units by Project	Streamlining	Density B Applic		Application Status	Project Type	Notes
		1			2	3	4 5 6							6	7	8	9	10		11	12	13				
Prior APN <sup>†</sup>	Current APN	Street Address	Project Name <sup>+</sup>	Local Jurisdiction Tracking ID	Unit Category (SFA,SFD,2 to 4,5+,ADU,MH)	Tenure R=Renter O=Owner	Date Application Submitted (see instructions)	Very Low- Income Deed Restricted	Very Low- Income Non Deed Restricted		Non Deed Restricted	Moderate- Income Deed Restricted	Moderate- Income Non Deed Restricted	Above Moderate Income	Units by Project	Units by projec	Total <u>DISAPPROVED</u> t Units by Project	Please select streamlining provision/s the application was submitted pursuant to.	Did the housing development application seek incentives or concessions pursuant to Government Code section 65915?	Were incentives or concessions reqested pursuant to Government Code section 65915 approved?	Please indicate the status of the application.	Is the project considered a ministerial project or discretionary project?	Notes*			
Summary Row: S	Start Data Entry Be							1	1	74	1	0	83		8 168	93	0									
	056-162-048	10200 West Front Rd	Mannon Residence #2	DEV23-0017	SFD		1/20/2023	0	0	0	1	С	С		1 2	2	0	NONE			''		New SFD and ADU locate			
	055-161-031	10890 Vista Rd	Ward Residence	DEV23-0047	SFD		5/8/2023	0	0	0	0	С	С		1 1	1	0	NONE					Development on slopes e			
	030-251-022	Ave		DEV23-0087	SFD	0	7/13/2023	0	0	0	0	C	1		0 1		0	NONE		No No		,	Development on slopes e			
	045-331-014	11600 EI Camino Real	Dove Creek Commercial Mixed Use	DEV23-0079	5+	0	8/2/2023	0	0	0	0	C	71		0 71	(	0	NONE	No	No	Pending	Discretionary				
	055-161-020	10835 Vista Rd	Saul Residence	DEV23-0100	SFD	0	9/26/2023	0	0	0	0	C	C		2 2	(	0	NONE	No	No.	Pending		Development on slopes e			
	054-151-056	8165 San Gabriel Rd	Caalra Basidanaa	DEV23-0101	SFD	0	9/27/2023	0	0	0	0	C	C		1 1	1	0	NONE	No	No.	Approved	Discretionary	Site contained sensitive h			
	030-292-048	6350 Marchant Ave	Marchant DMC	PRE23-0049	2 to 4	R	5/12/2023	0	0	0	0	C	4	1	0 4	4	0	NONE	No	No.	Approved	Ministerial				
		Ave	Navajoa Residential Units	PRE23-0084	2 to 4	R	8/14/2023	0	0	0	0	C	C		3 3	3	0	NONE	No	No No	Approved	Ministerial				
		Real		PRE23-0109	5+	R	11/9/2023	1	0	2	0	C	6		0 9	9	0	NONE	Yes	Yes	Approved	Ministerial				
	029-253-016	5705 Olmeda Ave	Residential Care Facility Paseo Paloma -	USE23-0072	ADU	R	7/12/2023	0	1	0	0	C	C	1	0 1	1	0	NONE	No	No No	Approved		ADU is a manufactured he			
	045-461-003	10331 El Camino Real	Paseo Paloma - State Surplus Land Act Affordable Housing Project		5+	R	12/4/2023			72					72	72		NONE	Yes	Yes	Pending	Ministerial	State Surplus Land Act			
	056-261-051	8388 Santa Rosa Rd	SB9 Lot Split - AT	SBDV23-0102	SFD	0	9/28/2023	3					1		1		0	SB 9 (2021) - Residential Lot Split	No	No	Approved	Ministerial				

Jurisdiction Reporting Year Planning Period	Association 2022 6th Cycle	(Jan. 1 - Dec. 21) 01/01/2021 - 12/31/2021												' indicates an og my contain auto-c	rional field aiculation formulas																										
					Annu	al Building Act	tivity Benort ?	Summary . N	Fable A2	ion Entitled	. Permits and	Completed III	dte																												
		Project Identifier			Unit Type		,,				ncomes - Comp								hold Incomes - Building Permits					Affordability by Household Incomes - Certificates of Occupancy										Housing with Financial Assist		al Assistance Assistance or Deed Term of Affordability			ed/Destroyed Uni	_	
								Atti	ordability by i	10usenora inc	comes - comp	pietea Entiner	nent				Attordability	by nousenoid in	ncomes - bu	liding Permits						Attordability 0	y nousenoid in	omes - Ceron	cates of Occupa				Streamlining	lefill	and/or Deed F	Restrictions	Restrictions	or Deed Restriction	Demotrane		
		1			2	3				4				5	•			,												11	12	13	14	15	16	17	18	19		20	
Prior APN*	CurrentAPN	Street Addmes	Project Name*	Local Jurisdiction Tracking ID	Unit Category (SFA,SFD,2 to 4,5+,ADU,MH)	Tenure vo tyRester tyOutser	eryLow- 1 ome Deed in esticaed Dee	Very Low- come Non ad Restricted	Low-Income Deed Restricted	Low-Income Non-Deed Restricted	Moderate- income Deed Restricted	Moderate- iscome Non Deed Restricted	Above Moderate- Income	Entidement Outs Approved	# of Units issue Entitlements	VeryLow- Income Deed Incom Restricted Deed R	Low- Low-I Non De stricted Rests	ncome Low-Inc ed Non De licted Restrict	come Model led licome ted Restri	ste- Moderate- beed Income Non- cted Deed Restricted	Above Moderate- Income	Building Parents State Issued	F of Units issued Building Permits	Very Low- income Deed Restricted	VeryLow- Income Non Deed Restricted	Low-Income Low-In- Deed Non-D Restricted Restric	Moderate- and Income Dec and Restricted	Moderate- income Non Deed Restricts	Above Moderate- d Income	Certificates of Occupancyor other forms of readiness (see instructions) Date(seed	F of Units issued Certificates of Occupancy or other forms of readiness	How many of the units were Extremely Low Income?	Please select the streamlining provision the project was APPROVED pursuant to, (may select multiple)	MENT UNION? YIN?	Assistance Programs for Each Development (may select multiple - see instructions)	Deed Restriction Type (mayselect multiple see instructions)	For units affortable without financial assistance or deed restrictions, explain how the locally determined the units were affortable (see instructions)	Term of Affordablishy or Deed Restriction (years) (if affordable in perpetully enter 1000)*	Number of DemolishedDestroyed Units	Demolished or Destroyed Units	Demolished/De stroped tis its Owner or Rester
Surreary Row	Start Data Entry Belo	w	_			_	0	0	67		0 0			1		E 0	0	- 67	12	0 20			193		0 0	0	5		1 1		7	-			_		Daniel on 2000 APRI resiscosi SI C				_
	049-232-041	7315 SAN GREGORIO RD		BRES22-0474	ADU	R				1						5		1				903000									0		NONE	Y			Raised on 2020 ACU regional SLC County study: 50% ACUs low, 50% moderate Raised on 2020 ACU regional SLC				
	029-292-035	5353 OLMEDA AVE 4		BRES02-0622	ADU	R				1						5		1				7(20)2023	1								0		NONE	Y	1				1		
	029-292-035	5353 OLMEDA AVES		BRES22-0623	ADU	R				1						,		1				799900	,								0		NONE	Y			moderate Stated on 2000 ACKU regional SLC County study: 50% ACKU low, 50% moderate Stated on 2000 ACKU regional SLC				
	049-022-034			BRES22-1221	ADU	R												- 1				421202	,			1				12/28/2023	,		NONE	N			County study: 50% ADUs low, 50%				
		9190 LAPAZ RD		BRESU2-1605	ADU	R				1				1				1				3/17/2022	,			1				11/14/2023	1		NONE	N			moderate Based on 2020 ADU regional SLC County study: 50% ADUs low, 50%		T .		
		SIGN ROSARIO AVE		BRES22-1609	ADU	0				1				1				1				2/24/2023	,			1				12/6/2023	1		NONE	Y			moderate Based on 2020 ADU regional SLC County study: 50% ADUs low, 50%				$\neg$
		2864 ROSITA AVE		BRESU2-1700	ADU	R				1				1				- 1				4/12/002	,										NONE	٧			moderate Sessed on 2020 ADU regional SLC County study: SO's ADUs low, SO's				$\neg$
				1 1	ADU	R				1				1				- 1				1								8192022			NONE	Y			moderate Based on 2020 ADU regional SLC County study: 50% ADUs low, 50%				_
		5352 ROSARIO AVE		BRES02-1717	ADU	B				1				1				- 1				3/17/2023	١										NONE	Y			Based on 2009 ADU regional SLC County study: SON ADUs low, SON			$\vdash$	
		7825 SAN MARCOS RD		BRES03-1718		0				1				1		1		- 1				3/3/19023						1					NONE	Y	<b>—</b>		moderate Sessed on 2020 ADU regional SLC County study: 50% ADUs low, 50%			$\vdash$	
		5318 CAPISTRANO AVE		BRES02-1726	ADU									1		1						10/4/2023								9/21/2022			MONE	v	<b>—</b>		moderate Based on 2000 ADU regional SLC County study: 50% ADUs low, 50%			$\vdash$	
		19079 ATASCADERO AVE		BRES22-1754	ADU									1		1						60200											NONE	Y			moderate Resed on 2020 ADU regional SLC County study: 50% ADUs low: 50%			+	
	056-371-050	8897 SAN RAFAEL RD		BRES02-1764						-				+		1						S/12/2022								11/9/2022			NONE	· ·	<del></del>		Stated on 2009 ADU regional SLC County study: S0% ADUs low, S0%		<del>                                     </del>	$\vdash$	
	031-104-025	7740 MRA FLORES AVE		BRES03-1871	ADU									+		1				-		524202											NONE	Y	<del></del>		moderate Based on 2020 ADU regional SLC County study: 50% ADUs low: 50%		<del>                                     </del>	$\vdash$	
	056-191-023	8664 PORTOLARD		BRES02-1973		R		_				,		-		1		_		-		8/21/2020	· '				_				,		NONE NONE	N N	<u> </u>		Based on 2020 ADUs regional SLC County study: 50% ADUs low: 50%			$\vdash$	
	049-092-037	1265 GARCIA RD		BRES02-1978		0		_						-		1		_		1		4282023	-				_				-		NONE	N Y	<u> </u>		tode site  Based on 2000 ADU regional SLC County study: 50% ADUs low, 50%			$\vdash$	
	031-381-009	9572 MARCHANT WAY		BRES22-1983										1		1						59200	·				_										moderate Stated on 2000 ACU regional SLC			-	
	056-121-000	BIEN COROMAR AVE		BRES22-2074	ADU	R						1		1		1				1		6/19/2023									0		NONE	Y	<b>├</b>		County study: 50% ADUs low, 50% moderate Based on 2020 ADU regional SLC		ļ	$\vdash$	
	056-271-042	10050 ATASCADERO AVE		BRES03-0027		R						1		1						1		47/202					_				0		NONE	٧			County study: 50% ADUs low, 50% moderate Based on 2009 ADU regional SLC County study: 50% ADUs low, 50%				
	049-092-027	1265 GARCIA RD		BRESD3-0185	ADU	0						1		1		1				1		\$11,900	1								٥		NONE	N	<b>├</b>		Parent on 2000 APRI respond St.C		ļ	$\sqcup$	
	054-151-021	9775 MORRO RD		BRES03-0089	ADU	R						1		_		1				1		626202									٥		NONE	٧			County study: 50% ADUs low, 50% moderate Based on 2020 AZU regional SLC			$\sqcup$	
	031-071-030	6900 MARCHANT AVE		BRES23-0093	ADU	R						1				,				1		6/1/202	,								0		NONE	٧			County study: 50% ADUs low, 50% moderate Stated on 2000 ADU regional SLC		<u> </u>		
	054-212-023	9634 CARMELITA AVE		BRES23-1102	ADU	R						1				1				1		10/19/2023	1								0		NONE	Y			County study: SO% ADUs low, SO% moderate Stated on 2020 ADU regional SLC		<u> </u>		
	049-033-033	2884 ORILLAS WAY		BRESU3-1183	ADU	R						1		1		,				1		10/30002	,										NONE	٧			Based on 2000 ADU regional SLC County study: 50% ADUs low, 50% moderate Based on 2000 ADU regional SLC				
	030-352-027	7250 TECORIDA AVE		BRES23-1346	ADU	R						1				,				1		10/25/202	1								٥		NONE	٧			Based on 2020 ADU regional SLC County study: 50% ADUs low, 50% moderate Proposed sales price based on				
	029-271-001	SIES GRAN PAGEO WAY		BRES00-0856	SFD	R	Т					1				1				1		95200	,								۰		NONE	Υ	1		Proposed sales price based on median price per sightfor similar housing units Proposed sales price based on				
		SIS1 GRAN PAGEO WAY		BRESUS-0857	SFD	R						1								1		95200	,										NONE	٧			median price per sightfor similar housing units				
	029-271-001	SIGN GRAN PAGEO WAY		995 S20 -0858	SFD	R						1				,				1		95202	,								0		NONE	٧			Proposed sales price based on median price per sq frior similar housing units				
	029-271-001	SIGN GRAN PAGEO WAY		BRES20-0859	SFD	R						1								1		95200	1								0		NONE	Y			Proposed sales price based on median price per sq frfor similar				
	000,074,004	SISS GRAN PAGEO WAY			SFD	R						1								1		95000	,										NONE	Y			housing units Proposed sales price based on median price per sightfor similar housing units				
	049-262-007 055-113-006	12715 ESCABROSO CT		BRES20-0860 BRES21-0860 BRES22-1696	9F0 9F0	0							1			1					1	5/15/2023 12/4/2023							1	9270023	1		NONE NONE	V N	-		and the same				=
	066-191-023	8660 PORTOLARD 2860 AMARGON RD		BRES23-1972 BRES23-1990	950 950	0											Ŧ		T			8/21/2023 4/20/2023									- 1		NONE NONE	Ÿ						Destroyed	-
	050-131-033 030-391-002	7805 BALBOA RD 8505 EL CORTE RD		BRES22-1995 BRES22-2043	950 950	Ö							1			1					1	8/16/2023 12/1/2023									4		NONE NONE	N V						=	=
	031-381-066	7925 PISMO AVE		BRES22-2046	SFD	0						1								1		524302	,								٠		NONE	Y			median price per sq fribr similar housing units	1		lacksquare	
		9500 MARCHANT WAY		BRES22-2053	950	0						1				,				1		10/9/2023									٥		NONE	٧			Proposed sales price based on median price per sq frior similar housing units				
	055-115-007	5400 CASCAREL RD 12465 SAN MARCOS RD		BRES02-0102	950 950	0		=			<b>t</b> .		-			3					-	91/2023 10/13/2023									- 6		NONE	N N						=	=
	030-461044	10165 EL CAMINO REAL	Cal Manor II	9RES22-1829	5+	R			67			1	1	6/20/2023		4		/		1		3/10/2023	N								- 0		NONE	¥			affordable howing manager's unit	1000		1	

Jurisdiction	Atascadero	
Reporting Year	2023	(Jan. 1 - Dec. 31)
Planning Period	6th Cycle	01/01/2021 - 12/31/2028

# ANNUAL ELEMENT PROGRESS REPORT Housing Element Implementation

This table is auto-populated once you enter your jurisdiction name and current year data. Past year information comes from previous APRs.

Please contact HCD if your data is different than the material supplied here

						Tab	lo B								
					Pogional			Drogross							
	Regional Housing Needs Allocation Progress  Permitted Units Issued by Affordability														
	1		1		Permit	tea Offics issi	ued by Allord								
Inc	ome Level	RHNA Allocation by Income Level	Projection Period - 01/01/2019- 12/31/2020	2021	2022	2023	2024	2025	2026	2027	2028		Total Units to Date (all years)	Total Remaining RHNA by Income Level	
	Deed Restricted	207	-	3	-	-	-	-	-	-	-	-	3	204	
Very Low	Non-Deed Restricted	201	-	-	-	-	-	-	-	-	-	-	ŭ	201	
	Deed Restricted	131	-	1	-	67	-	-	-	-	-	-	110	21	
Low	Non-Deed Restricted		7	12	11	12	-	-	-	-	-	-			
	Deed Restricted	151	1	1	-	8	-	-	-	-	-	-	118	33	
Moderate	Non-Deed Restricted		6	53	29	20	-	-	-	-	-	-			
Above Moderate		354	100	66	13	8	-	-	-	-	-	-	187	167	
Total RHNA		843													
Total Units			114	136	53	115	-	-	-	-	-	-	418	425	
			P	rogress toward ex	tremely low-incom	e housing need, as	determined purs	uant to Governme	ent Code 65583(a)(1	<b>)</b> .					
		5		•	•				•	•			6	7	
		Extremely low-income Need		2021	2022	2023	2024	2025	2026	2027	2028		Total Units to Date	Total Units Remaining	
Extremely Low-Inco	me Units*	104		-	-	-		-	-	-	-	-	-	104	

# ANNUAL ELEMENT PROGRESS REPORT Housing Element Implementation

Jurisdiction	Atascadero		1
Reporting Year	2023	(Jan. 1 - Dec. 31)	
		Table D	
	Program Imple	ementation Status purs	uant to GC Section 65583
Describe progress of all p	rograms including local efforts to remove go	Housing Programs Progr vernmental constraints to the element.	ress Report maintenance, improvement, and development of housing as identified in the housing
1	2	3	4
Name of Program	Objective	Timeframe in H.E	Status of Program Implementation
Program 1.A: Adequate Sites	(266 units) The City can adequately accommodate the City's current RHNA under existing General Plan and Zoning Regulations standards (266 units remaining after cerdits for approved projects). The residential sites inventory to address the current RHNA consists of 11 mostly vacant sites with capacity to yield 497 new units. The City will maintain an inventory of available sites for residential development and provide it to prospective residential developers upon request, and the City will continue to track the affordability of new housing projects and progress toward meeting the City's RHNA. The City will also continue allowing housing development on RMF-24 properties identified in the Housing Element Sites Inventory as a by-right use, not subject to a conditional use permit, specific plan, or discretionary action. By right includes but is not limited to housing developments in which at least 20 percent of the units are affordable to lower income households.	Ongoing; annual assessment of status of housing sites inventory as part of the annual reporting process to the State	2023 represents the third year of the City's 6th RHNA cycle. The City remains on track to provide sites adequate for affordable housing. Insert statement justification
Program 1.B: No Net Loss	The City will evaluate residential development proposals for consistency with goals and policies of the General Plan and the 2020-2028 Housing Element sites inventory and make written findings that the density reduction is consistent with the General Plan and that the remaining sites identified in the Housing Element are adequate to accommodate the RHNA by income level. If a proposed reduction of residential density will result in the residential sites inventory failing to accommodate the RHNA by income level, the City will identify and make available additional adequate sites to accommodate the its share of housing need by income level within 180 days of approving the reduced density project.	Ongoing; as part of the entitlement review process, evaluate new projects for consistency with General	The City has not processed any applications for sites identified in the Housing element that do not align with Housing element goals and policies.

ITEM NUMBER: C-2 03/26/24 DATE: **ATTACHMENT:** 1

(5 mixed-use projects) Continue to allow mixed residential and commercial development and promote second- and third-story residential development in the Downtown zoning districts. To increase project certainty and streamline development, the City will consider identifying appropriate, mid-block locations, outside of downtown, for future mixed-use/residential development (in Program 1.C: Mixed-Use commercial zoning districts) while considering appropriate jobs/housing balance and fiscal impacts. Considering market conditions and development costs, the City will provide, when possible, developer incentives such as expedited permit processing and flexible development standards for units that are affordable to lower-income households. Ongoing; identification of The City will publicize these incentives on mixed use consectually. the City's website (www.atascadero.org) areas as part of a to make them available in a timely fashion.

The City continues to allow and supports mixed-use development within the Commercail Retail, commercail Professional, and Commercail Neighborhood zonina districts.

mixed-use opportunity comprehensive General Plan update (to be initiated in 2021)

(255 units) Promote the

development of accessory dwelling units (ADUs) by (255 units) Promote the development of adopting an ADU ordinance accessory dwelling units (ADUs) by provisions in State law, adopting an ADU ordinance addressing the latest adopting an ADU ordinance addressing the including permit latest provisions in State law, including streamlining ADUs by providing written information at the City's planning counter and on the City's website.

2023: 24. development of ADUs by providing written information at the City's

planning counter and on the

City's website.

permit The City Has adopted its ADU ordinance and was funded under the REAP processes. program to design and pre-review 6 stock plans for ADUs ranging in size from permit streamlining processes. Provide preprovide preprovides design and pre-review 6 stock plans for ADUs stock plan program streamlines the review process
encouraging development of ADUs and
plans as a tool for
plans as a tool for
and provides design cost savings to homeowners. The city also anticipates
encouraging development of ADUs and
provides design and pre-review 6 stock plans for ADUs stock plan program streamlines the review process
encouraging development of ADUs and
plans as a tool for
plans lowering plan review costs for applicants of ADUs and lowering plan the City. Promote development of minus costs for applicants of ADUs and lowering plan the City. Promote development of minus costs for applicants of ADUs and lowering plan lowering plan

Program 1.D: Accessory **Dwelling Units** 

Program 1.E:

**Needs Housing** 

Development

(15 units) Provide housing opportunities to meet the special housing needs of special needs residents (including the elderly, disabled, developmentally disabled, large families, the homeless. farmworkers, and extremely low-income households) by giving priority to development projects that include a component for special needs groups in addition to other lower-income households.

The City has approved an expansion to California Manor for 76 senior units. Permits have been issued and the project is under construction with completion slated for late 2024. The city also approved an expansion of a transitional housing development for low income foster youth.

Ongoing

#### Program 1.F: Housing for Persons with Disabilities

persons with disabilities, including persons with developmental disabilities, by implementing the following actions: developers who seek state and federal monies in support of housing construction and rehabilitation targeted for persons with disabilities, including with developmental Provide regulatory incentives and concessions to projects targeted for persons with disabilities, including persons with developmental disabilities. § Work with local organizations such as the Tri- Support grant applications-Counties Regional Center and Transitions Mental Health Association to implement an education and outreach program informing local families about planning period; develop housing and services available for persons with informational material disabilities, including developmental disabilities. The within two years of Housing program will include the development of an Element adoption; provide informational brochure availablic counters, libraries, incentives for development and on the City'

(25 units) Assist in meeting the housing needs for

of housing for persons with disabilities - ongoing

The City approved an expansion to the empire Apartments project which houses lower income disabled individuals. The project would provide 15 new units and 15 rehabed units. The City activly supports the SLO Non-Profit Housing Corporation in securing grant funding for this project.

The City currently implements State law for all projects requesting use of the State Density Bonus program. Because State law focuses on moderate income, the City has not historically seen implementation of the density bonus program result in lower income units. However, some more recent mixed-use

developmetns and higher density residential formats have resulted in 2 low

projects that would target low income individuals that would add 152 low

Bonus Law with adoption expected in 2024 in conjunction with Objective

The City is in the process of reviewing options for an updated affordable

been discussed by the community and Council as the program is refined. Further Council and community input will take place during the Citywide

housing strategy. As the strategy has been developed, program options have

ncome units to the City's housing stock if funding can be obtained. These

projects (Empire, Macadero, Cal Manor 2, and Del Rio Ridge) utilized the State

Density Bonus for development incentives as well as some bonus units). The

City is also updating our Municipal Code for consistency with new State Density

income units and 1 very low income unit (The Block, Atascadero Ave Apartments, Emerald Court). In addition, the City has approved 4 non-profit

# Bonus

(50 units) Maintain an affordable housing density bonus ordinance that establishes Program 2.A: Density procedures for obtaining and monitoring density bonuses in compliance with state Updated density bonus law. Update the City's density bonus ordinance adoption - within ordinance to remain in compliance with two years of Housing Government Code §65915.

Element adoption: reviewing ordinance for compliance with State law

onaoina

Design Standards.

General Plan Update provcess

(50 units) Evaluate the City's inclusionary housing policy and consider replacing the current inclusionary policy with an inclusionary housing ordinance. inclusionary ordinance must be consistent with state density bonus regulations and address changing economic and regulatory considerations. The City will continue to monitor the impact of its inclusionary housing policy/ordinance on production of market rate housing in response to market conditions. If the City's inclusionary housing approach presents an obstacle to the development of the City's fair share of regional housing needs, the City will consider revising the policy/ordinance Review the City's current accordingly.

(5 affordable units) Evaluate the adoption

inclusionary housing policy within two years of Housing Element adoption

#### Program 2.B: Inclusionary **Housing Ordinance**

### of a policy to determine the best use of City Affordable Housing In-Lieu funds to Program 2.C: Affordable support the creation of new affordable housing units in Atascadero. Work with Housing In-Lieu funds

affordable housing developers and identify Affordable Housing In-Lieu funding to address the housing needs of funds policy evaluation extremely low-income households and within two years of Housing totally and permanently disabled persons. Element adoption; identify funding sources annually

The City will evaluate fund options once an affordable housing strategy is identified and adopted. The City has pledged \$400,000 of our curernt fund to Del Rio Ridge, a 42 unit non-profit low income project awaiting full funding opportunities.

# Housing

Assistance

Provide pre-application technical assistance to affordable housing providers to determine project feasibility and address zoning and code compliance Program 2.D: Affordable issues in the most cost-effective and Technical expeditious manner possible. If not already initiated via potential projects, annually consult with local affordable housing developers, including offering letters of support for grant applications, advising on local zoning and code 

consultation

The City continues to provide pre-app consultation for all projects to determine feasibility and building and fire code standards. Recently, the City has coordianted with Del Rio Ridge, California Manor 2, and expansion of a nonprofit transitional home for low income foster youth.

Program 2.E: Affordable Housing Development Incentives	processing and developer impact fee deferrals for units that are affordable to lower-income households, including extremely-low income households. Atascadero will promote these incentives to developers on the City's website and during the application process.	The City currently provides deferred impact fee payments for housing development deferring payment until permit final. Other incentives are being considered as part of the Inclusionary/affordable housing program noted above, including an impact fee deferral and loan program to further assist the financing projects targeted to lower-income households. The deferral and loan program was adopted in 2023.
Program 2.F: Mixed-Use Standards	Adopt mixed-use development standards that facilitate high-quality development and that strike a balance between the community's need for housing and the City's need to preserve viable commercial land uses to help sustain the City's ability to provide essential services. During the formulation of development standards, the City will assess the potential for residential density increases for mixed-use projects. The City will pursue the drafting of new mixed-use developments standards and Objective Design Standards (Program 3.B) to ensure that the City's planning and design goals for mixed-use projects and multi-family housing are met.	The City received grant funding to develop objective design standards that include mixed-use development standards. The projecrt is expected to be complete in 2024.
Program 2.G: Specific Plans	Continue to require the use of specific plans or planned developments for residential projects of 100 or more single-family units to ensure that the distribution of land uses, infrastructure requirements, and implementation measures are consistent with the General Plan and the City's development goals and needs.	The City has commenced our comprehensive General Plan update and will continue to utilize Specific plans for larger-scale single-family residential developments.
-	Continue working with non-profit organizations that address homelessness to aid residents in need and provide technical support as needed. Continue cultivating a close relationship with the El Camino Homeless Organization (ECHO) to maintain a safe and secure shelter that meets the immediate needs of families and individuals who have become homeless. Cooperate with non-profit groups and local religious organizations to allow the temporary use of churches as homeless shelters. Continue to support local programs that provide emergency resources such as motel voucher programs and emergency food provision.	The City works closely with local non-profit organizations to facilitate programs and locations that meet the needs of homeless and transitional populations.
	Review and, if necessary, revise siting regulations for single-room occupancy units (SROs) to comply with State law.	Staff has not yet begun this process. It is anticipated that SRO's will be analyzed as part of the City's comprehensive General Plan update.

Provide, when possible, developer incentives such as expedited permit

**ITEM NUMBER:** C-2 03/26/24 DATE: **ATTACHMENT:** 1

Continue streamlining the project review § Reviewing, and if process by: revising local review necessary, procedures to facilitate a streamlined review process § Accommodating SB 35 streamlining applications or inquiries by creating and making available to interested parties an informational packet that explains the SB 35 streamlining 3.A: provisions in Atascadero and provides SB Process 35 eligibility information § Continuing to consolidate all actions relating to a specific project on the same Council or Commission Continuing to review minor project modifications through the Design Review Committee and more substantial changes through a Planning Commission process Maintaining pre-approved stock
Ongoing; SB 35 development plans to streamline the plan informational material check process for ADUs In compliance with SB 330, adopt objective design standards to ensure that the City can provide local guidance on design and

The City continues to consolidate items on one agenda and provide pre application information to housing applicants. The City received grant funding to develop ADU stock plans and plans were finalized and released for use in early 2023. The ADU stock plans provide pre-reviewed building plans for units ranging in size from 320sf to 1,000sf and the City is expanding their use to UDU developmetns and multi0-family infill to increase housing options, streamline the process, and reduce project costs.

The City received grant funding to adopt objective design standards. The

project is expected to be completed in late 2024.

within two years of Housing Element adoption

clearly articulate objective design standards for by-right projects as allowed by state law. Adoption of objective design standards will facilitate high-quality

**Design Standards** 

Program

Development

Streamlining

residential development and compliance Program 3.B: Objective with state objectives. The objective design standards will ensure provision of adequate private open space, parking, and architectural features, consistent with state law. Part of the objective design standards creation process will include assessing how the standards can be used to encourage a variety of housing types and limit the size of residential units on multi-family zoned properties to encourage units that are affordable by design.

Within two years of Housing Element adoption

To reduce constraints to multi-family housing production, the City will review and revise the Conditional Use Permit (CUP) requirements for multi-family housing in conjunction with adoption of objective design standards and to comply with the Housing Accountability Act. The Atascadero Zoning Regulations require a CUP for residential projects in the RMF zone over 11 units, excluding RMF-24 properties identified in the Housing Element sites inventory, which are allowed by right. Any revisions to Zoning Regulations will not affect the by-right approval of multi-family projects in the RMF-24 zone on Housing Element sites, which are not subject to a CUP or a Specific Plan. Revisions are intended to facilitate
the permitting process for multi-family Modify CUP requirement
housing and will be consistent with any bywithin two years of Housing
right or streamlining requirements

Element adoption in
conjunction with adoption identified in state law. The City will conjunction with adoption periodically evaluate the approval process of objective design for housing projects to ensure compliance standards; monitor with the intent of the Housing approval process for housing the housing development -Program 3.C: Multi-Family Accountability Act.

onaoina

The City will review CUP triggers with the adoption of objective design

**Housing Permitting** 

Program 3.D: RMF Zone Height	Amend the Zoning Regulations to remove number of stories limit in the Residential Multi-Family (RMF) Zone and regulate based on height in feet, allowing for adequate emergency response and community character preservation. Amend Zoning Regulations definitions and exceptions to height limits, as appropriate, to facilitate three-story development in the RMF Zone.	Amend the Zoning Regulations to remove number of stories limit in the Residential Multi-Family (RMF) Zone and regulate based on height in feet, allowing for adequate emergency response and community character preservation. Amend Zoning Regulations definitions and exceptions to height limits, as appropriate, to facilitate three-story development in the RMF Zone.	Completed - the City updated the zoning regulations in 2021 to remove the number of stories restriction and increase height for architectural features.
Program 3.E: Small Lot Subdivisions	Consider adopting small lot subdivision standards that incorporate specific site and building development standards (such as parking, height, yard space, architecture) in exchange for flexible minimum lot sizes. Consider allowing small lot subdivisions without rezoning. Small lot subdivision standards can eliminate the need for multi-family planned developments that are currently subject to a rezoning process. Establishing a set of high-quality standards for each small lot subdivision, instead of minimum lot size, can save substantial staff time and applicant costs and would allow for increased creativity with site design while increasing ownership opportunities for all income segments of the community (affordable by design).	Ongoing; review small lot subdivisions as part of a Comprehensive General Plan and Zoning Regulations Update	The City received grant finding and is expected to adopt regulations with the adoption of the General Plan Update in early 2024.
Program 3.F: Rura Residential Development Standards	designation on the Zoning Map and	Housing Element adoption as part of a Comprehensive	The City will review all zoning districts as part of the comprehensive General Plan Update and will adopt revisions as needed.
Program 3.G: Emergency Shelter (ES) Overlay Zone	Review the Emergency Shelter (ES) Overlay Zone for continued compliance with state law; evaluate the need and expand the zone, as appropriate, to other appropriate properties, subject to the locational and operational criteria outlined in the Zoning Regulations.	Within two years of housing element adoption	The City works closely with ECHO, the non-profit organization that runs the shelter in the existing ES overlay zone. The City will continue to monitor need for expansion and added services.
Program 3.H: Specia Needs Housing Laws	Review the Zoning Regulations and if necessary, make changes to ensure compliance with the Supportive Housing Streamlining Act (AB 2162) and AB 101 (Low-Barrier Navigation Centers). AB 2162 requires supportive housing to be considered a use by right in zones where multi-family and mixed uses are permitted, including nonresidential zones permitting multi-family uses, if the proposed housing development meets specified criteria. AB 101 requires that Low-Barrier Navigation Centers (LBNC) be a byright use in areas zoned for mixed-use and nonresidential zones permitting multi-family uses. LBNC provide temporary room and board with limited barriers to entry while case managers work to connect homeless individuals and families to income, public benefits, health services, permanent housing, or other shelter.	Within two years of adoption of the Housing Element	The City will be reviewing zoning districts and uses with the upcoming General Plan Update.

**ITEM NUMBER:** C-2 03/26/24 DATE: ATTACHMENT: 1

Continue to work with the development community to identify and mitigate any constraints on access to financing for multifamily development. The City will conduct regular stakeholder meetings with members of the development community, including representatives from local nonprofit housing organizations, developers, and real estate brokers to solicit feedback. Continue to facilitate understanding of the impacts of economic issues, employment, and growth on housing needs among financial, real estate, and development professionals in formalized settings, such as the Economic Round Table

Program 3.I: Housing **Financing Constraints** 

Ongoing

Program 3.J: Governmental Constraints

**Facility Fees** 

Non-

Continue to monitor and evaluate development standards and advances in housing construction methods. Although the City has limited influence over nongovernmental constraints, if nongovernmental constraints are identified, the City will review, and if necessary, revise, any development regulations or processes that can potentially lessen those

To encourage affordability by design, the

Ongoing

City will modify the Capital Facility Fee schedule to index fees based on size of unit, providing lower rates for small units where there is a demonstrated nexus. The Program 3.K: Capital City will continue to monitor impact fees and the Capital Facility Fee schedule to identify barriers to housing development, particularly affordable units. If constraints Capital Facility Fee are identified, the City shall revise the fee modification within two schedule accordingly while balancing years of Housing Element infrastructure needs to support housing adoption; impact fee development. monitoring and revisions ongoing

> In accordance with Government Code Section 65589.7, immediately following City Council adoption, the City will deliver to all public agencies or private entities that provide water or sewer services to properties within the City of Atascadero a copy of the 2020-2028 Housing Element.

The City will also confirm that the agencies and entities providing water or sewer Program 3.L: Water and services have procedures in place to grant Sewer Service Providers priority for the provision of water and sewer services to proposed developments that include housing units affordable to lower income households (Government Code Section 65589.7). The City will also explore possible options to ease the burden of water service fees (working with the Atascadero Mutual Water Company) and sewer service fees (through the Department of Public Works) for affordable housing projects (both deedrestricted and market rate affordable

Within 30 days of adoption of the Housina Element: coordination - ongoing

The City communicates with non-profit organizations and housing developers regularily regarding funding challenges and grant opportiunities. Unfortunately, most grant applications are heavily weighted to communities with State identified disadvantaged communities. Our local SLOCOG has revised this analysis to include additional factors that more accurately identify known areas that shoud be considered disadvantaged from a funding perspective however, these regional definitions cannot be used in many State level applications, creating additional fiunding obstacles for lower income housing opportunities. Further, the added costs from increased requirements in the State building code updates and infrastructure costs assocaited with development within a semirural community, in addition to Water Quality Contral Board Requirements and increased CEQA challenges from special interest groups make financial feasibility difficult to attain without subsidy.

The City continues to attend building industry seminars and is a lead participant in local ICC chapter meetings. Current identified constraints include solar requirements for new residential projects which significantly drive up costs, accessibility requirements that make projects infeasible when dealing with a City with challenging topography, State stormwater management requirements, limited funding for streets, roads, and other City infrastructure that drive up permit costs and fees, PG&E costs and availability to support new construction, outdated disadvantaged community mapping that limits Atascadero's ability to be competitive in grant funding opportunities for affordable housing, infrastructure, services, the cost of construction materials, and lending hesitency.

The City has adopted a fee schedule that reduces fees for the development of accessory dwelling units that are greater than 750 sqaure feet and waives impact fees for units less than 750 sqaure feet. The City is currently working with a fee consultant to update the capital facility fee program and evaluate a program that encourages smaller units and affordablity by design.

Completed - The City distributed the final Housing Element to key City Staff in charge of sewer facilities and to the Atascadero Mutual Water Company, the City's water service provider.

Encourage and facilitate energy conservation and help residents minimize energy-related expenses by: Promoting environmentally sustainable building practices that provide cost savings to homeowners and developers; § Providing informational material at the Community Development Department counters from PG&E and others that detail The City continues to comply with this program energy conservation measures for new and existing buildings, the benefits of the Green Building (San Luis Obispo Green Build), and resources to assist lowerincome households with energy-related expenses; and Continuing to strictly enforce the state energy standards of the California Green Program 3.M: Energy Building Code. Conservation Ongoing Amend the Zoning Regulations to remove the definition of "immediate family" from Program 3.N: Definition the Zoning Regulations and any standards related to that definition, including Section This update was completed with our annual zoning update in 2022 of Immediate Family 9-6.107(a)(1)(i) and 9-6.107(a)(3), which requires immediate family to occupy accessory dwelling units in the A zone. Within two years of Housing Element adoption Amend the Zoning Regulations for the RS Zone to comply with California Health and 3.0: Safety Code Section 17021.6, which Program Farmworker Housing in consisting of no more than 36 beds in Updates to the RS zone have been completed n 2022. RS Zone group quarters (or 12 units or less designed for use by a single household) be Within two years of Housing treated as an agricultural use. Element adoption (20 units) As new projects, code enforcement actions, and other While the City does not have many units that are considered unsafe or opportunities arise, the City will degraded, local non-profit organizations regularily look at grant funding investigate ways to meet its housing needs opportunities to expand and rehabilitate existing lower income housing. The Program 4.A: Housing through rehabilitation and preservation of City has recently approved 2 such projects (Empire Apartments and Macadero Rehabilitation and existing units. The City will continue using Apartments) that will rehabilitate approximately 34 units and add an additioanal 21 units under renewed 55 year deed restrictions. These projects are awaiting Preservation code enforcement to identify housing secured funding. In addition, the City is working with property owners at 5455 El maintenance issues and to expedite Camino Real to upgrade and rehabilitate 10 units rented to lower-income rehabilitation of substandard and individuals through a subsidized program. deteriorating housing by offering technical assistance to homeowners and occupants. Ongoing Continue to participate in federal grant programs, such as the Community The City participates in federal grant programs including CDBG, while seeking Program 4.B: Community Development Block Grant (CDBG) other grant opportunities, however there are limited funds available in our Development Block program, to obtain loans and/or grants for region and most funds are utilized for minor accessiblity improvements to aid Grant edestrain access near housing and transit. housing rehabilitation and homeless services. Ongoing

**ITEM NUMBER:** C-2 03/26/24 DATE: ATTACHMENT: 1

such as the County Housing Authority, Habitat for Humanity, the San Luis Obispo County Housing Trust Fund, and Peoples' Self-Help Housing, to preserve existing affordable housing and to pursue funding for new affordable housing units. Utilize inclusionary housing funds, as available and appropriate, to assist in the development of affordable housing by non-Local non-profit organizations regularily look at grant finding opportunities to profit agencies. Continue to encourage expand and rehabilitate existing lower income housing development. The City developers to work with agencies such as has recently approved 2 such projects (Empire Apartments and Macadero Program 4.C: Affordable the California Housing Finance Authority Apartments) that will rehabilitate approximately 34 units and add an additional Preservation (CHFA) and the Department of Housing 21 units under renewed 55 year deed restrictions. These projects are awaiting and Development and Urban Development (HUD) to obtain secured funding. The City is also working with People's self-help housing to loans for development of new multi-family develop 42 units at 2455 El Camino Real for low and extremely-low households. rental housing for low-income households. City Staff assists with grant applications when needed. Specifically, the City will: Contact potential affordable housin Annual meetings, during developers preparation of annual  $\ensuremath{\mathbb{Z}}$  Assist non-profits and other housin review of the Housing advocates in preparing applications for Element, to discuss funding funding opportunities and financings opportunities, vacant and Provide regulatory concessions an opportunity sites, and status incentives, as necessary, to encourage and of affordable housing facilitate the construction of affordable projects; ongoing collaboration The City will continue to monitor the status of subsidized affordable projects, rental projects, and mobile homes in the City and provide technical and financial assistance, when possible, to ensure longterm affordability. This will involve Program 4.D: Affordable contacting owner/operators of subsided The City does this as part of our annual affordable hosuing verification Housing at Risk of projects annually to determine the status of the units and their potential to convert Conversion to market-rate. If projects are at risk, the City will maintain contact with local organizations and housing providers who may have an interest in acquiring at-risk units. The City will keep track of and apply for funding opportunities to preserve atrisk units and assist other organizations in applying for funding to acquire at-risk Contact owners/operators annually and ongoing (preserve 230 vouchers) Continue to work with the Housing Authority of San Luis Obispo (HASLO) for administration of the Program 4.E: Housing Choice Voucher program (formerly Section 8). The City utilizes this The City continues to support this program **Choice Vouchers** relationship for program implementation and income verifications and will support additional Housing Choice Vouchers in the Ongoing Preserve and protect homes that have historical and architectural significance, Program 4.F: Historic such as the Colony homes, through The City currently maintains a database of historic homes and continues to encourage use of the Secretary of Interior's standards. The City is in the continued implementation of the Historic process of preparing a historic preservation ordinance to codify policies with **Building Conservation** Site (HS) overlay zone and by maintaining a expected adoption in late 2023. GIS-based map of historic buildings and Ongoing Continue enforcing the Condominium 4.G: Conversion Ordinance (Chapter 12 of the Condominium Zoning Regulations) to reduce the impacts The City continues to enforce the condo conversion ordinance of condominium conversions on lower-Conversion cost rental housing. Ongoing

Continue to work with non-profit agencies,

Housing

Program

Program Infrastructure

Prioritize street and infrastructure 4.H: improvement projects to benefit highneed areas, including existing high-density residential areas.

Ongoing

The City rates roads annually based on existing conditions and maintenance schedules. The Majority of the City's high density residential locations are located along El Camino Real, our most significant arterial. The City's wastewater treatment plant is nearing capacity and construction of new fadcilities are needed to accomodate future growth. The City is seekign funding for this expansion. In additin, the City's existing wastewater collection infrastriucture is in need of repair and replacement in many locations. Funding options for these repairs and impacts on future growth will be abalyzed as part of the 2045 General Plan Update. The City continues to look for funding sources to repair and replace aging infrastructure, however, lacking a State defined disadvantaged community designation limits City options.

Program 5.A: **Housing Services** 

referral services for those persons who believe they have been denied access to housing because of their race, religion, sex, marital status, ancestry, national origin, color, or disability, family status, sexual orientation, source of income, or political affiliation. The City will educate Community Development Department staff on how to respond to complaints received regarding potential claims of housing Fair discrimination. Staff will be trained to provide the person with an informational handout detailing the process of reporting and filing a claim through the California Department of Fair Employment and Housing. The staff will notify the City Manager and the City Attorney's office of the intent to file a claim and will be available to provide assistance to the person filing a claim, as needed. Information on Fair Housing law and how to file a claim will also be made available on the City's website and at the : Ongoing; online fair Community Development Department.

Continue to provide information and complaint

The City provides informatroin and has brochures available at our front counter and on-line

housing information to be available within one year of Housing Element adoption

The City will promote and affirmatively further fair housing opportunities and promote housing for all persons, including those protected by the California Fair Employment and Housing Act and any other state and federal fair housing and planning law. The City will: 

Ensure that all developmen applications are considered, reviewed, and approved without prejudice to the proposed residents, contingent on the development application's compliance with all entitlement requirements. Accommodate persons with disabilities who see

Program Housing

reasonable waiver or modification of land use 5.B: controls and/or development standards pursuant to Affirmatively Further Fair Regulations.

- ☑ Work with the County of San Luis Obispo to implement the regional Analysis of Impediments to Fair Housing Choice and HUD Consolidated Plan. ☐ Facilitate public education and outreach b creating informational flyers on fair housing that will be made available at public counters, libraries, and on the City's/County's website.
- Conduct public meetings at suitable times accessible to persons with disabilities, and near public transit. Resources will be invested to provide interpretation and translation requested at public meetings.
- Prioritize community and stakeholder engagement during controversial development decisions

Onaoina

The City continues to support and work with groups to further fair housing and access to public meetings.

# 2023 Annual General Plan and Housing Element Progress Report





"Dedicated to enhancing, and preserving Atascadero's character and safety by helping people plan, and build quality projects."



## **Table of Contents**

1.1	Introduction	. 2
2.1	General Plan Activities	. 2
3.1	2023 Planning Division Applications & Entitlements	. 2
3.2	2023 Building Division Applications & Inspections	. 3
3.3	Housing & Residential Growth	. 4
34	Non-Residential Development	5



### Section 1 - Introduction

### 1.1 <u>Introduction</u>

Every year, the City produces a report on the status of its General Plan and Annual Housing Progress (APR) to provide an overview of actions taken to implement this comprehensive plan during the past year, consistent with California Government Code section 65400, subdivision (a)(2). This report is provided to the City Council, Planning Commission, and other interested parties to assist in gauging the progress the City is making on the programs related to the General Plan and housing production. The annual report fulfills State law requirements and evaluates the number of housing units that have been approved and completed. The Housing APR, along with a General Plan Progress report, must be reported to the Department of Housing and Community Development (HCD) and the Office of Planning and Research (OPR).

### Section 2 - General Plan Activities

### 2.1 General Plan Activities

The General Plan states the community's goals, objectives, policies, and implementation measures (i.e., ways to achieve the goals and objectives). As a policy document, the General Plan establishes goals and policies for decision-makers. Using these policies, City staff, the City Council, and the Planning Commission take steps toward achieving the larger goals of the City. The City focuses on implementation programs contained in the General Plan through daily operations of the City.

The City's General Plan was adopted in June 2002. The City's last major update of the General Plan was undertaken in 2020 with the City's adoption and certification of the 2021-2028 Housing Element Update. The City began its comprehensive General Plan Update process in early 2021 and is expected to adopt a new General Plan by the end of 2024 that will provide a city blueprint through 2045.

## **Section 3 – Planning & Building Yearly Activities**

### 3.1 2023 Planning Division Applications & Entitlements

The Planning Division Highlights

• 65 applications in process in 2023



 Paseo Paloma (People's Self-Help Housing) – 72-unit affordable multifamily housing on Atascadero State Hospital Surplus Land (El Camino Real and Musselman Drive

## **2023 Planning Projects**

2023 Major Planning Projects					
Project Name	Status	Address	Project Type		
Affordable Housing Development Impact Fee Deferral	Adopted	Citywide	Citywide Policy Plan		
CEQA/Development Process Streamlining	In Process	Citywide	Citywide Policy Plan		
Objective Design Standards / Small-lot subdivision standards	In Process	Citywide	Citywide Policy Plan		
Barrel Creek	Approved early 2023	6005 Del Rio Road	Development Plan		
Marketplace	Under Construction	1905 El Camino Real	Development Plan		
Cal Manor Affordable Housing project	Under Construction	10165 El Camino Real	DRC Review		
TEN850	Under Construction	10850 El Camino Real	Final Map - Subdivision		
Del Rio Ridge (People's Self-Help Housing)	In Process	2455 El Camino Real	DRC Review		
The Edge	Approved	2470 El Camino Real	DRC Review		
La Moda Downtown Mixed- Use	Approved	5730 El Camino Real	DRC Review		
Dove Creek Commercial Mixed Use	In Process	11600 El Camino Real	Development Plan		
Citywide General Plan Update	In Process	Citywide	General Plan Amendment		

### 3.2 2023 Building Division Applications & Inspections

### 2023 Highlights

- Received and processed 2,205 building permit applications (up from 2,106 in 2022 and a record year)
- In 2023, City inspectors made 1,667 construction and safety-related inspections associated with building permit activity (down from 1,759 in 2022).
- The Building Division "finaled" or completed 1,303 building permits (up from 1,279 in 2022 and a record year)



### 3.3 Housing & Residential Growth

The California Census data estimates that the City's population in 2023 is 29,684 residents, which is relatively stable from 2022 and remains slightly below the reported 2021 population. 2023 was a record year for building permit processing, issuance, and final/completion. While housing production was less than in 2022, where we saw an increase from the limited growth in 2020 due to COVID, 2023 has remained similar to previous years in terms of housing growth. The City adopted an updated Housing Element in late 2020 and began progress toward the 6<sup>th</sup> cycle Regional Housing Needs Allocation (RHNA). The City has also commenced a citywide comprehensive General Plan Update slated to be completed in late 2024.

The following table shows residential projects of significance under construction or entitled in 2023, along with the number of affordable units in the project.

Major Residential (Development Review and/or Construction) Activity in 2023						
Project Name	Address	Housing Type	Number of Units (remaining Entitlement)	Number of Units (Construction or Finaled)	Number of affordable or accessible units	
Grand Oaks Micro- Community	4711 El Camino Real	Detached Single- Family / Live-work	4 units	10 finaled, 16 under construction	3 deed restricted, 27 affordable by design (moderate)	
Emerald Court	2505 EI Camino Real	Residential Multifamily	11 units		1 very low	
Emerald Ridge	2605 El Camino Real	Residential Multifamily	172 units	36 finaled	0	
Curbaril Mixed-Use	8045 Curbaril Avenue	Residential Multifamily	53 units		53 low	
Del Rio Ridge/People's Self Help Housing	2455 El Camino Real	Residential Multifamily	42 units		42 very low and low	
Ten850	10850 EI Camino Real	Attached single-family / multi-family		75 (under construction)	15 (potential for more as affordable by design - moderate)	



California Manor II	10165 EI Camino Real	Apartment		76 units (under construction)	75 deed restricted (67- low, 8 - moderate), 1- moderate manager unit
La Moda Downtown Mixed-Use	5730 EI Camino Real	Residential Multifamily	9 units	9	3 deed restricted (1- very low, 2 low)

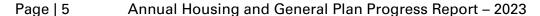
### RHNA 2020-2028

State housing law requires that each municipality establish quantified objectives for their fair share of regional housing needs by income group. Deed-restricted affordable housing counts towards meeting the quantified objectives. The quantified objectives are for the period of 2020-2028. The City adopted our 6<sup>th</sup> Cycle Housing Element with a RHNA of 843 total units. The City has made strides toward meeting its RHNA obligation in each income category. Grant funding opportunities will be key to achieving the low and very-low allocation.

	Ext/Very Low	Low	Mod	Mkt rate	TOTAL
2020		5	4	36	45
2021	3	13	54	66	136
2022		11	29	13	53
2023		79	28	8	115
RHNA	207	131	151	354	843
2019 – 2020 Credits		5	4	36	45
Remaining Balance	204	81	32	195	449

### 3.4 Non-Residential Development

The following table shows significant non-residential permits ranked by project valuation provided as a part of building permit issuance in 2023. La Plaza was completed in 2022 and continues to add significant commercial opportunities to the downtown core.





2023 Non-Residential Building Permits Issued and Processing							
Business Name	Permit Status	Address	Project Type	Valuation			
Arco Gas Station	Finaled	9590 El Camino Real	New Construction	\$ 1,026,593.61			
Taco Bell	Finaled in early 2023	7835 El Camino Real	New Construction	\$ 1,300,000			
Sonic	Under Construction	4500 San Palo Road	Conversion/ Major Tenant Improvement	\$ 300,000			
Coastal Pit Stop	Under Construction	1860 El Camino Real	New Construction	\$ 979,607.88			
Coast Hills Credit Union	Under Construction	8900 Pueblo Avenue	Major Tenant Improvement	\$ 1,200,000			
Stafford Mixed- Use	Under Construction	3710 El Camino Real (3 buildings)	New Construction	\$ 2,122,824.50			
Valley Fresh Market	Under Construction	1905 El Camino Real	New Construction	\$ 2,500,000			
Marketplace Retail	Under Construction	1905 El Camino Real	New Construction	\$ 1,008,333.30			



C-3 03/26/24



# **Atascadero City Council**

# Staff Report - City Manager

### **Consideration of Sales Tax Measure**

### **RECOMMENDATIONS:**

### Council:

- 1. Direct staff to prepare a Draft Resolution and Ordinance for City Council consideration at the June 11, 2024, meeting to place a ½-cent local sales tax override measure on the November 2024 ballot.
- 2. Provide staff direction on what should be included in the Draft Ordinance.

### **REPORT-IN-BRIEF:**

The maintenance, funding, and condition of the City's infrastructure, particularly roads, has been a top priority of the City Council for many years. Addressing critical infrastructure needs was a strategic priority of the City Council for the 2013-2015 budget cycle and Measure F-14, a one-half cent (0.5%) sales tax increase to fund infrastructure repairs, was placed on the November 2014 ballot. The measure passed with over 58% voter approval and went into effect in April 2015, generating approximately \$3 million per year. Although Measure F-14 is a general tax (meaning it can legally be used for a general government purpose), the tax was intended to fund the City's street repair, maintenance, and rehabilitation projects.

The Measure F-14 funds are specifically earmarked for the improvements of neighborhood roads and over 80 neighborhood roadway segment projects have been completed since June 30, 2023. Without these funds it is unlikely any local road segments would have been completed and very few collector road projects would have been funded. Measure F-14 will sunset on March 31, 2027, unless renewed by voters. Should a tax measure not be taken to voters to continue the 0.5% sales tax, there will be little to no funding for the 26 neighborhood roadway segments contingently programmed after April 2027, and it is anticipated that no additional neighborhood road projects would be programmed or completed.

### **DISCUSSION:**

### Measure F-14

The City of Atascadero owns and maintains approximately 145 centerline miles of public roadway. This extensive system is the backbone of housing, commerce, and recreation within the community, and its repair and maintenance is a top priority. Funding the

needed maintenance, repair, and replacement of these roadways had been a concern for the City of Atascadero since before incorporation. The City had some success in procuring grants and other funding sources for roads and was able to slow the overall deterioration of roads; however, the City continued to slip backward and was facing the gradual nationwide reduction of general road funding and state and grant funding drying up. In addition to the reduced availability of these past funding sources, state and federal agencies began looking to local jurisdictions to contribute more for repairs to state routes through their jurisdictions. Knowing that these factors had and would continue to increase the speed at which are roads are deteriorating, the City Council began to look for alternative solutions.

Leading into the 2013-2015 Budget Cycle, the City Council began investigating the potential of a sales tax measure. Through education and outreach efforts, the Council was able to receive input from and gauge citizen's interest in a sales tax measure for roads. There was strong community interest in a sales tax measure and as a result of that interest, and to secure funding for infrastructure needs such as repair and maintenance of neighborhood roads and other aging roadways, a sales tax measure was placed on the November 2014 ballot. In November 2014, Atascadero voters approved Sales Tax Measure F-14, increasing the City sales tax rate by one-half cent (0.5%). These additional revenues, approximately \$3 million annually, were earmarked for the repair and maintenance of neighborhood roads and other roadways. A nine-member Citizens Oversight Committee reviews revenues, expenditures, and the annual road report detailing the receipt, expenditure, and projects funded for the previous fiscal year.

In addition to the Measure F-14 monies, the City also receives funding from Gas Tax, the State's Road Maintenance and Rehabilitation Program (commonly known as SB 1), as well as federal/state grants. From sources other than Measure F-14, the City spends an average of about \$1.7 million each year in street repair, maintenance, and rehabilitation projects. However, in preparation for Measure F-14, an analysis of the City's streets and their pavement condition index (PCI) demonstrated that, in order to just maintain existing conditions, investment in street repair, maintenance, and rehabilitation should total more than \$4.8 million per year. The City has not done an updated analysis, but based on current construction costs, it is estimated this amount would be even greater. While the other funding sources are utilized by the City to conduct routine maintenance on City roadways and maintain and improve arterial roadways, funds approved under Measure F-14 are specifically earmarked for the improvements of neighborhood roads and other roadways (classified as local and collector roads).

What does road "repairing and maintaining" mean? Road repair projects are typically larger road projects that repair or rehabilitate the road to address a structural issue or other deficiency in the road pavement. These projects may include cold in-place recycling, hot-mix asphalt overlays and isolated, partial and/or full-depth road reconstruction. Road maintenance projects are also typically large projects that are designed to preserve or resurface those roads that are in good or fair condition (non-structural issues). These projects may include asphalt crack sealing, chip sealing, slurry or micro-surfacing. In this case, "repairing and maintaining" would not include routine maintenance such as isolated

pothole repair, shoulder maintenance, vegetation control, striping only projects, street crew staffing costs or routine sign replacement. Nor would it typically include betterment projects to significantly widen or increase the capacity of roads, bikeways, trails, or sidewalks. However, drainage improvements and culvert pipe replacement work may be included with repair and rehabilitation projects if a culvert pipe below the road pavement fails and needs replacement. Drainage improvements will correct standing water on pavement that creates safety issues for traveling motorists and decreases pavement life and performance.

What does "neighborhood roads and other roadways" mean? All City roads are classified into three categories—local, collectors, and arterials:

- Local roads typically only serve those lots directly fronting the road and not through traffic. These would be considered neighborhood roads and include such roads as Tunitas Avenue, Palomar Avenue, Nogales Avenue, and Carmelita Road.
- Collector roads funnel local traffic from neighborhood roads to arterial streets.
   These roads would be considered "other roadways" and would include such roads as Graves Creek Road, Dolores Avenue, and Capistrano Avenue.
- Arterial roads carry the largest amount of traffic and would also be considered "other roadways". Arterials include such roads as El Camino Real and Traffic Way.

### Measure F-14 Success

Over the past nine years, the City has completed over 13 projects totaling \$17.2 million in neighborhood road repairs, with an additional \$19.2 million committed towards uncompleted projects. 80 neighborhood road segments equaling 52 centerline miles have been addressed with the funds received from this measure and the overall pavement condition index (PCI) in the City has raised by 2 points since the measure was passed. This 2-point increase in PCI (47 to 49) is a significant improvement from the estimated 17 point decrease (PCI of 30) expected had Measure F-14 not passed. Furthermore, the PCI was also expected to drop to 40 over this 10-year period (2014-2024) even with the additional Measure F-14 funding, but the PCI has held relatively steady during this period. This success is related to higher-than-expected Measure F-14 revenue, utilizing Critical Point Management (CPM) for selecting road projects, value engineering during design, and favorable bidding and construction management.

In 2015, a nine-member Citizens Oversight Committee was established and meets annually to review revenues and expenditures from the collection of the Measure F-14 tax, reviews the Annual Road Report prepared by the City, and submits the Committee's findings and conclusions to the City Council. Additionally, the City produces and mails to all properties in Atascadero an annual Community Road Report providing information on Measure F-14, including where the revenues are being spent, projects completed during the previous fiscal year, and those projects slated to be funded by Measure F-14 in the current fiscal year.

Measure F-14 will sunset on March 31, 2027. To keep the City's PCI steady and address the 26 roadway segment projects contingent upon funds generated by a sales tax

measure, and to have necessary funding for additional neighborhood road projects, continuation of the 0.5% sales tax increase is necessary.

### Sales Tax Measure Process

Because Measure F-14 will sunset, a new tax measure increase must be approved by the voters to continue the collection of the current 0.5% sales tax increase. Regarding increases to the sales tax rate, to make a change to any general tax rate, the change must be approved by the voters. The City Council does not have the authority to raise taxes, only to put a measure on the ballot. To place a tax measure on the November 5, 2024, ballot, it takes a 2/3 vote of the City Council (at least 4 members). If passed by the Council and the electorate, the tax would be effective no sooner than the first day of the first calendar quarter of 2027. Therefore, the tax would be effective no sooner than April 1, 2027, and would be a seamless transition from the Measure F-14 sunset to the implementation of the new tax measure. To be clear, this measure would not be a 0.5% sales tax on top of the current Measure F-14 0.5% sales tax—it would supplant Measure F-14 once that measure sunsets.

Proposition 218, approved in 1996, now requires that all City tax election measures be placed on the same election when City Council Members are selected unless a financial emergency is declared. The next Council election is scheduled for November 5, 2024. Subsequent Council elections are held every two years.

To place the local sales tax measure on the next ballot, the Council needs to act prior to August 2024. In order to provide staff enough time to submit the proper paperwork and related resolutions and ordinances a decision must be made at the June 11, 2024, Council meeting.

### Sales Tax Options

If the City Council decides to move forward with a sales tax measure, and in order to draft the measure, decisions on the following key issues will need to be made:

### Amount of Increase

Staff recommends that the current one-half cent (0.5%) be continued as the local sales tax override amount. Significant neighborhood roadway work has been completed with the funds collected from Measure F-14 and more work remains in the pipeline and waiting to be programmed upon approval of a new measure. Staff believes that the City needs the 0.5% to continue to address neighborhood roadway repair and maintenance and to maintain, and potentially incrementally increase, the City's overall PCI.

### Citizens Oversight Committee

Citizen committees can also be popular with the electorate. The City's Measure F-14 and Measure D-20 sales taxes have a Citizens Oversight Committee that reviews, annually, how the funds are spent and reports to the Council and the community annually on where the funds are spent. Staff is recommending the continuation of a Citizens Oversight Committee.

### Annual Road Report

It is important that the public be able to see where the funds are being spent in order to give assurance that they are being spent properly. Because the tax is a general sales tax, any proceeds from the sales tax will have to be deposited into the City's general fund. Because of this, the revenues and expenditures from this sales tax measure may be more difficult to discern in the large standard financial reports that the City currently produces. For Measure F-14, the ordinance contains language that states that the City shall produce an annual road report that shows the fiscal year revenues from the tax, fiscal year expenditures of the tax, and any remaining balances to be carried over into the next fiscal year. The report is reviewed by the Citizen Oversight Committee and forwarded to the City Council along with any findings or recommendations made by the Oversight Committee. The report is also widely distributed to the public, through such means as the website, mailers and/or other methods. Staff recommends the continuation of the Annual Road Report.

### Advisory Measure

An advisory question is a type of ballot measure in which citizens vote on a nonbinding question. While this offers voters an opportunity to say how they would like the additional revenues to be spent, the advisory measure is not legally binding on the City. Advisory Measures were an industry trend in 2014 and their use has fallen out of favor in subsequent election cycles. An Advisory Measure will increase staff time as well as the cost of placing the measure on the ballot. Council priorities include transparency and good fiscal management and, since an Advisory Measure is not binding on the Council, the Council can and has previously taken specific actions to ensure additional tax revenue is being spent as the voters desired. For Measure F-14, Council directed and staff produces the annual Community Roads Report, separately tracks and manages the tax measure's revenues and expenditures, and continues to provide public education and outreach/promotion of the purpose and results of the tax measure's revenues. Bearing in mind increased costs, and Council's commitment to transparency, good fiscal management, and the intent to continue to use funds for road rehabilitation and maintenance, staff does not recommend an Advisory Measure.

### Sunset Clause

Sunset clauses state that a tax measure ends or "sunsets" after a certain period of time. They are particularly popular when the tax will be used for a project of limited duration or to fund one-time expenditures. In this case, the need for the tax is an ongoing need – repair and maintenance of the City's roads and infrastructure. Given the success of Measure F-14 and the need to continue maintaining and potentially incrementally increasing the City's overall PCI, it would not make sense to project future tax revenues to program out the continued repair and maintenance of neighborhood roads, only to have to abandon those future projects once the tax measure sunsets. Because a sunset clause severely reduces future funding for neighborhood roadway projects, needing to return to the voters time and again to request renewal of an otherwise successfully programmed and managed tax measure takes significant staff time and resources, and there are measurable

costs associated with placing a measure on the ballot, staff is not recommending that a sunset clause be added to the measure.

As part of the process for placing a measure on the ballot, it is recommended that the City invest in an educational and outreach program to engage citizens and businesses on the success of Measure F-14, the ballot measure process, and the purpose and implementation date of the new measure. Legally, the City is required to take a new sales tax measure to the electorate and cannot simply "renew" Measure F-14. Since this would appear on the ballot as a new measure (for example Measure X-24), which would begin at the termination of Measure F-14 in April 2027, it is important for voters to understand that this is not an additional 0.5% on top of what is currently being collected in Atascadero, rather this will allow for a seamless continuation of the collection of the 0.5% approved by voters in 2014.

### Conclusion

The current sales tax increase, Measure F-14, has been used successfully since its passage in 2014 to fund neighborhood roadway repair and maintenance projects on 36% of the City's maintained roadways. Measure F-14 will sunset on March 31, 2027. While the City does have other funding sources for roadway projects, these sources are constrained, programmed for those roadway projects not covered by Measure F-14, and the City would not be able to use these other funding sources to supplement the loss of Measure F-14 funds. A new sales tax measure is needed to continue the good work that has been accomplished as a result of the passage of Measure F-14.

Council must decide whether there is enough interest to move forward in placing a measure on the November ballot. If Council wants to move forward, Council should direct staff to bring back an item at the June 11 meeting to provide ample time to gather and submit all required documentation to the County. At the June 11 meeting, Council must decide whether to ask the community if they want to continue with the current ½ cent on taxable sales to be used to maintain neighborhood roads in the City. The Council will never be voting on whether the sales tax should be continued; but rather whether the voters should be given the opportunity to decide if continuing the additional ½ cent sales tax is the right thing for the community.

If Council decides to move forward, the Council will also need to decide on:

- Should the amount remain at one-half cent (0.5%) per dollar of taxable sales
- Should an Advisory Measure be included?
- Should the measure include a sunset clause?
- Should the Citizens Oversight Committee be included in the ordinance?
- Should the requirement for an Annual Road Report be included in the ordinance?
- Should the City invest in an educational and outreach program?
- Are there other considerations that Council would like to see in the draft ordinance?

Because June 11 is the last day that Council can adopt the necessary resolutions and ordinance, and Council has additional priorities that staff continues to work on, it is

important that Council give staff clear direction on what they expect to see in the ordinance as there may not be time to come back at a later Council date.

### **FISCAL IMPACT:**

The total cost of placing the measure on the ballot and engaging in an educational and outreach program is estimated to be \$45,000 of budgeted General Funds and would involve staff time. If the Council later votes to put the tax measure on the ballot, the proposed sales tax measure would generate an estimated \$3 million annually in additional revenue beginning April 2027.

### **ALTERNATIVES:**

- 1. Council may not pursue an increase to the sales tax rate.
- 2. Council may ask staff for additional information.